

City of Hartford Planning and Zoning Commission

Adopted May 12, 2020



contents

0

introduction

- 3 letter from the mayor
- 4 our starting point

1

- 5 **vision**
- 6 eight overall priorities
- 7 five action areas
- 8 ten key recommendations
- 9 ten transformative projects

2

1 time & place

3

- 7 five action areas
- 18 green
- 26 grow
- 34 live
- 42 move
- 50 play

4

- 8 process
- 59 timeline
- 60 public participation
- 63 research
- 66 prior plans
- hartford 400

5

- 68 **addenda**
- 69 hartford city map
- 70 future land use map
- 71 state law issues
- 72 acknowledgments
- 74 image sources



letter from the mayor



Dear Fellow Hartford Residents,

Every ten years, each municipality in Connecticut must develop a plan for the next decade. We wanted to do more than that. Our goal was to lay out a vision for where we want our community to be when the City of Hartford turns 400—fifteen years from now, in 2035.

Over the last year, more than two thousand residents participated in this planning process, discussing and debating our strengths and weaknesses, sharing their aspirations and hopes. Under the leadership of our Planning & Zoning Commission, those countless hours of deliberation and partnership were distilled into the plan you see here today.

Hartford is a great city with a rich history. More than 14,000 years after Native American peoples first settled on this land, we have a beautifully diverse community that values our differences and strives for an inclusive, equitable, prosperous future. Over the past few years, we have seen new energy, vitality, and investment. But we have so much more to do.

We have bold goals for our community, including reconnecting Hartford fully to the riverfront, completing ten transformative economic development projects, implementing the ambitious plans for our parks and bike infrastructure, becoming Connecticut's live music capital, and perhaps most importantly, cutting gun violence in half.

From those big, ambitious goals to the hundreds of smaller ones, our city plan represents the aspirations of families in every neighborhood, residents old and new, our anchor institutions and our newest businesses and non-profits. Our ability to achieve those goals will depend on our ability to work together, within the City and within the region. We must prioritize our collective progress over narrow interests—to build a strong and thriving Capital City.

At the same time, we must recognize that we are finalizing this plan amidst an unprecedented global pandemic, which will continue to have a profound effect on the social, economic, and physical wellbeing of our community for months and perhaps years ahead. But we will not let this crisis lower our ambitions. Instead, we will draw on Hartford's incredible spirit of selflessness, resilience, pride, and faith—and work tirelessly to make this plan a reality.

Sincerely,

Luke A. Bronin Mayor



our starting point

who

you: the 125,000 residents of Hartford, and everyone in the region who has a stake in Hartford's rise

what

an ambitious, shared vision for the Capital City

when

now (2020) through 2035, a 15-year span leading to the 400th anniversary of Hartford

where

the 18 square miles of Hartford, which is the economic and cultural heart of the Connecticut Valley

why

to make the Capital City more sustainable, prosperous, equitable, mobile, and vibrant in the hopes of increasing overall community well-being

how

through the cooperative effort of residents of Hartford and the region working together to achieve priorities, large and small, across five interconnected areas of focus

Fifteen years from now in 2035, our city will turn 400. What kind of Hartford do we want on that great birthday? And how do we make it happen?

Over the last year, nearly 2,200 people have suggested answers to these questions through tailored surveys and more than 50 meetings. We have heard from seniors and schoolchildren, residents and suburbanites, athletes and librarians, businesspeople and artists.

This City Plan reflects their ambitious, shared vision for a Hartford that is dramatically more sustainable, prosperous, equitable, mobile, and vibrant. Simplified, we could call this the Green-Grow-Live-Move-Play vision.

A city plan sets forth a vision for the future. Before we begin, it's important to take stock of the present. Hartford has achieved a lot in recent years.

Yet there is much more to do. Hartford still suffers from the effects of past policies, such as redlining, educational disinvestment, and destructive urban renewal. These policies perpetuated racial and economic segregation. Many of our residents feel locked out of opportunity.

Now is the time to act. We can change our trajectory if we think together, work together, and act together. Residents of Hartford will play the largest role in realizing this City Plan. But we also have to build bridges with people in neighboring communities across the Connecticut Valley.

That is why, under the umbrella of the "Hartford 400" initiative, we are coordinating our City Plan with a region-wide vision for the whole Connecticut Valley. Both the City Plan and the Hartford 400 Plan share the Green-Grow-Live-Move-Play framework to imagine what's possible as we move into Hartford's fifth century.

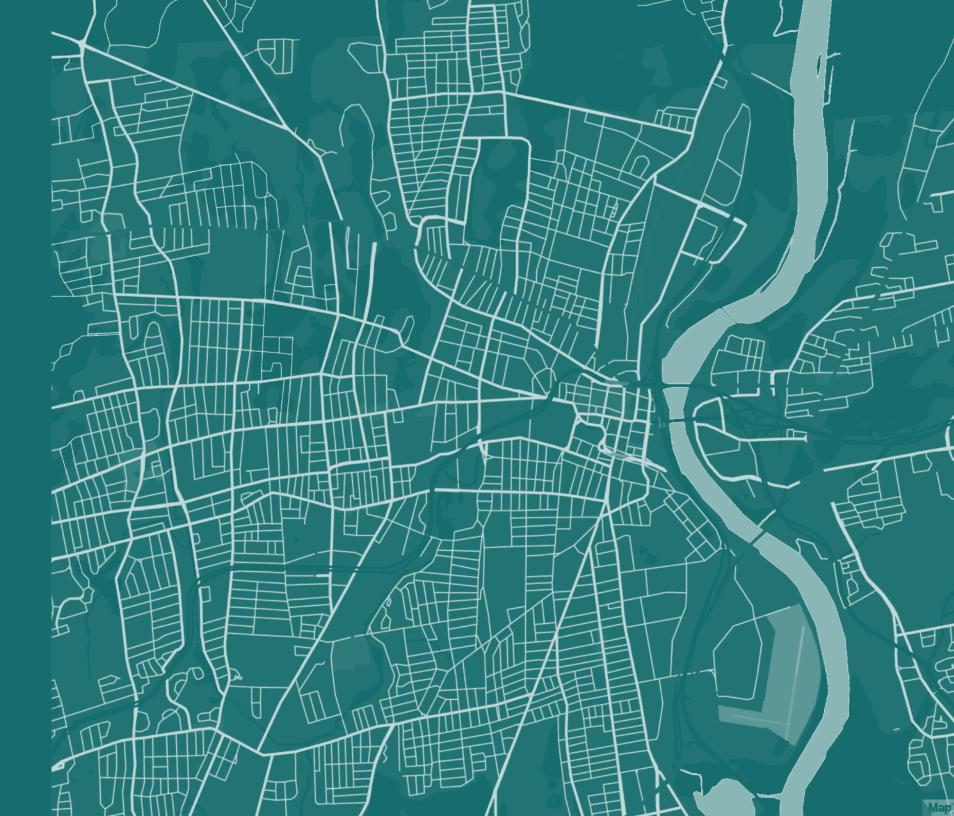
In the end, the City Plan and the Hartford 400 Plan represent all of us, connected, in the valley we share: each person, family, community, block, street, business, organization, company, town, and city.

Please join us now, at the starting point. Make Hartford yours—and help make Hartford the place we envision together.



vision

- eight overall priorities
- five action areas
- ten key recommendations
- ten transformative projects



eight overall priorities

To become more equitable and prosperous, we need to grow. To grow we need to attract new businesses and create jobs. To attract investment and talent, we need to create exceptional quality of place. To enhance quality of place, we must make the city and valley more sustainable, mobile and vibrant. This calls for a unifying vision.

In listening to the thousands of people who provided input into this City Plan, we have developed an overall vision for radically improved community well-being: higher life satisfaction, happiness, and quality of life. Within this overall vision, we have identified eight more specific priorities. If a suggestion was not likely to achieve one of these priorities, it was not included in the City Plan.

The eight overall priorities are:



unity

create a sense of unity and pride, and soften neighborhood, citysuburb, and racial-ethnic divisions



securit

foster the economic, educational, food, transportation, and physical security of households



health

become a healthy city with a holistic approach to addressing the well-being of individuals and families



identity

create a strong and coherent identity through place-making and marketing



density

fill vacant lots, attract new visitors, and increase residential population by 10% throughout the city



connection

strengthen neighborhood main streets and their connections to downtown and other town centers



ingenuity

cultivate human curiosity, wonder, and creativity in our schools and the community at large



nature

maximize the benefits of our natural resources, from the River to trees, to improve well-being overall



five action areas

These five interconnected action areas help organize our City Plan. If we make substantial progress in each of these areas by 2035, Hartford will become more sustainable, prosperous, equitable, mobile, and vibrant.

We have developed ambitious, specific strategies for thirty different areas.

Working together, we can achieve them.

green

ENERGY FAUNA FLORA RESILIENCY RIVER WASTE To Green Hartford...
we need to make a more
sustainable environment

The city has an award-winning environmental sustainability initiative that has earned national recognition for its efforts in agriculture, green infrastructure, and renewable energy.

grow

AVENUES
CONSTRUCTION
DEVELOPMENT
ENTREPRENEURSHIP
KNOWLEDGE
WORKFORCE

To Grow Hartford... we need a more **prosperous** economy

With start-up entrepreneurs and established companies alike, we're building an innovation economy that is growing fast, and we've created a service corps to bring job skills to hundreds of youth.

live

FOOD
HEALTH
HOUSING
SAFETY
SCHOOLS
SOCIAL SERVICES

To Live Hartford... we need a more **equitable** community

Quality, affordable housing is going up in nearly every neighborhood, along with new and rebuilt schools, streetlights, community gardens, medical facilities, and park improvements.

move

AIRPORTS BIKING BUSES RAIL ROADS WALKING To Move Hartford... we need more **mobile** transport

New commuter rail and bus rapid transit, and investments in walking and biking, are improving the way we move, while our popular regional airport is growing rapidly.

play

ARTS
CULTURE
HISTORY
PARKS
SPORTS
TOURISM

To Play Hartford...
we need more
vibrant culture

Our stadiums, museums, music halls, and neighborhood cultural attractions are pulling in visitors from across the Northeast, and downtown is emerging as a vital urban hub once again.



ten key recommendations

While we aim to advance all of the strategies identified in this City Plan, as a community, we have prioritized 10 key recommendations. Here's what we believe we must achieve for Hartford to be dramatically more sustainable, prosperous, equitable, mobile, and vibrant in 2035.

green



Reconnect Hartford to the Connecticut River



Protect, repair, and expand our tree canopy

grow



Build the Transformative Projects



Market Hartford to the region and beyond

live



Cut gun violence in half



Make "No More Slumlords" a reality and invest in existing housing stock

move



Complete 100% of our bike plan



Expand bus and rail service throughout the region

play



Complete 100% of our parks plan



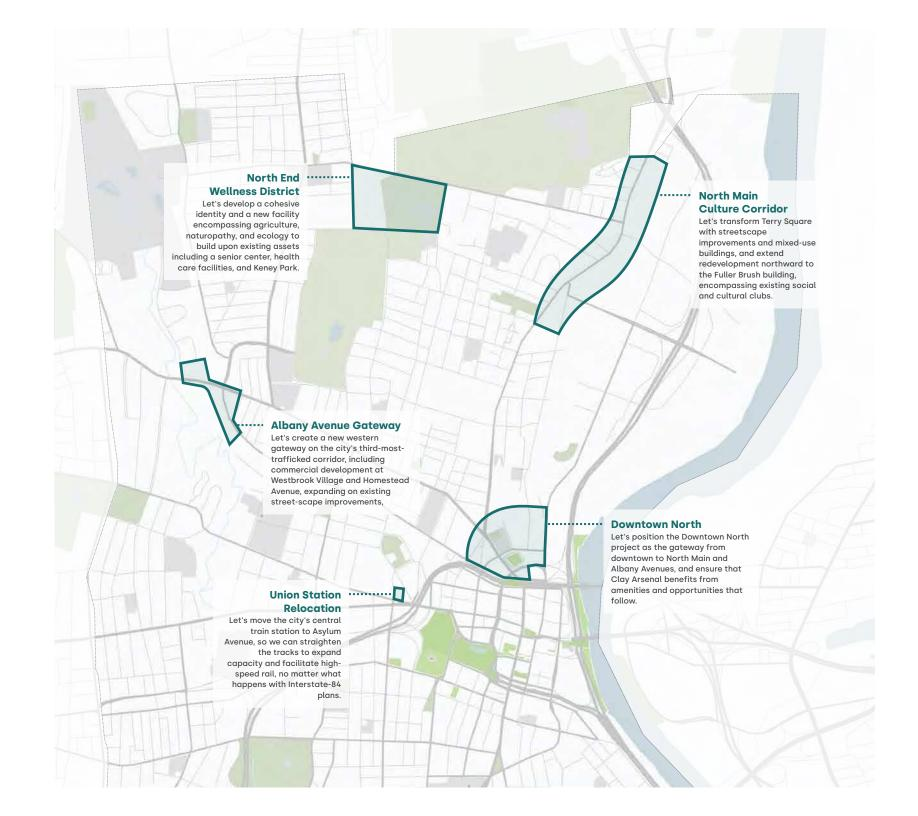
Become the state's live music capital



ten transformative projects

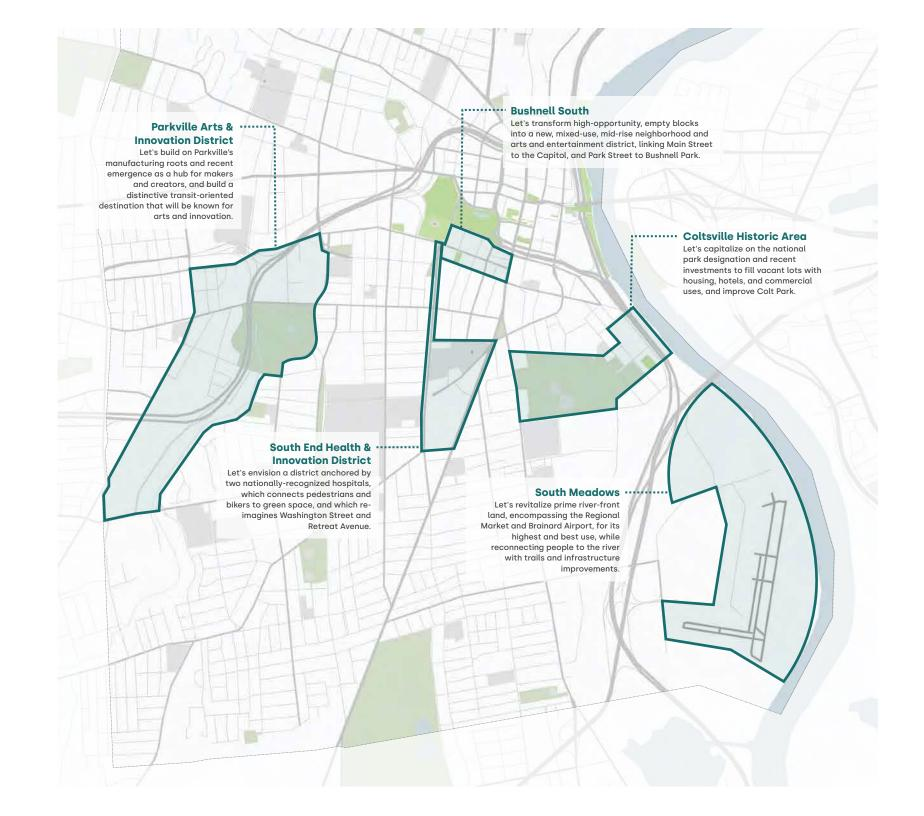
Our city will always be defined by the character of our neighborhoods, which we hope will be even stronger and more vibrant in 2035. But with this City Plan, we also have the opportunity to think of the big projects that will knit parts of our community back together physically, while helping to catalyze growth and foster a sense of unity and pride.

Our transformative real estate development projects, seven of which are in opportunity zones and two of which are in the North Hartford Promise Zone, are:






ten transformative projects





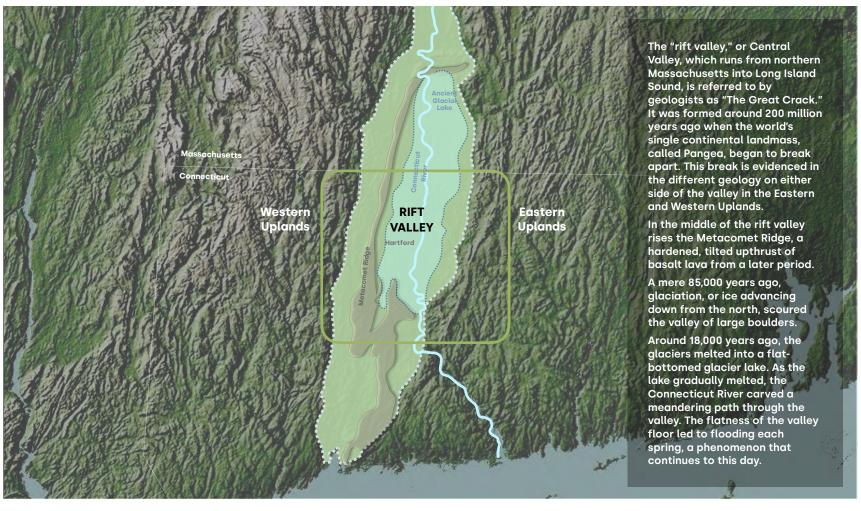


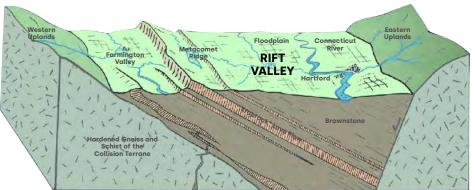
THISTOCKET THE A PARTY AND A P

200 Million Years Ago

A Pre-Historic Geological Rift Valley Swept by Glaciers

Hartford and the Connecticut Valley lie in an ancient geological formation. That pre-historic landform has influenced the location and growth of the settlements, towns, and cities of the valley to this day. Understanding that influence can help explain the shape of our region today, and how we can grow sustainably in the generations to come.









A glacier lake comparable to the Connecticut Valley's glacial Lake Hitchcock during the Ice Age



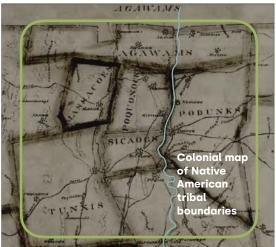
12,500 B.C.–1600sFourteen Millenia of Pre-Colonial Human Habitation

For thousands of years, Native American peoples have inhabited the Connecticut Valley. The colonists acquired land, likely through some combination of negotiation, obfuscation, and force, from the heads of the various tribes.

We must recognize that we are on the land of the Sequin, or Connecticut River Indians, some of the many Algonquin nations in the northeast when Europeans arrived here. The broad lowland valley, bisected by the Connecticut River, proved attractive for several tribes, as fertile ground supported relatively dense settlement.











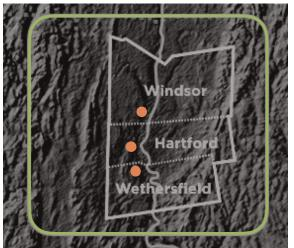
1635-2020

Nearly Four Hundred Years of City Settlement

During the 1630s, settlers arrived from the crowded Boston colonies looking for fertile land with room to grow. In the Connecticut Valley they found scattered Native American settlements of peoples who had lived in the valley for millennia, but whose numbers had already been traumatically reduced by diseases brought to the New World by European explorers and colonists. The colonists negotiated with the heads of the various tribes to acquire land.

Three major colonies were established: Hartford (1633), Wethersfield (1634), and Windsor (1635), vast areas that were later subdivided into 21 smaller towns. Many of these were situated along upland tributaries of the Connecticut River, safely elevated above the frequent floods of the valley floor.











2020

The Green Crossroads of New England

Development patterns within and outside Hartford have evolved over four hundred years. Today, Hartford is uniquely positioned. Most of this City Plan will be focused on existing assets and opportunities within city limits. But it is important to note how well Hartford is located in relation to other places, too.

We have easy access to natural beauty and agriculture, mountains and the sea; a central position along the "knowledge corridor"; and a mid-point position between the Northeast's two major metropolitan areas, Boston and New York.

We have an opportunity to transition to an economic, natural, transportation, and knowledge crossroads. Even in 2020, geography continues to play a role in determining our destiny.





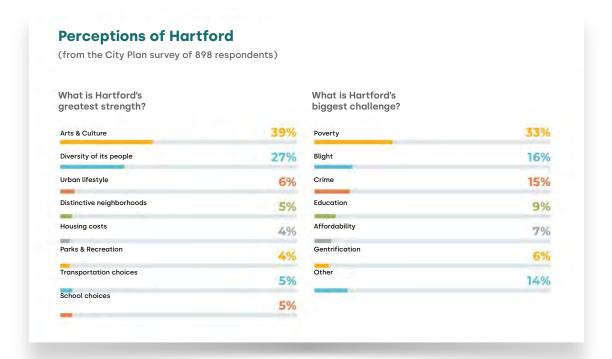
2020-2035

Fifteen-Year Countdown, Consensus, Cooperation

We are writing this City Plan in 2020. The Hartford of the future must build on our strengths—like those in arts, culture, and diversity—and tackle our challenges, the greatest of which are poverty and equity.

Fifteen years from now, 2035 will mark the 400th anniversary of Hartford. Our City Plan, and the regional Hartford 400 effort with which it is aligned, focuses on what we can accomplish together.

We will be guided by a comprehensive vision and a clear set of goals. What can we do to improve the "quality of place" for everyone in and around the Capital City?



Pre-Colonial Native American settlement: 12,500 years Hartford, Wethersfield, Windsor, Connecticut Colony

100th200th
1735
1835

400th

The Hartford region (and Connecticut as a whole) celebrated the 300th anniversary, or Tercentenary, in 1935, with a huge parade and a commemorative postage stamp and coin. No celebrations are recorded for the Centennial or Bicentennial

THE NEW YORK TIMES SUNDAY, OCTOBER 18, 1998.

HARTFORD PARADE VIEWED BY 400,000

March of 15,000 is a Climax to Celebration of Tercentenary of Connecticut.





300th

1935

CITY PLAN

five action areas

- green
- grow live
- move
- play



environment more sustainable

green400

Hartford has undertaken significant efforts to become one of the greenest cities in New England. In 2018, we adopted an innovative Climate Action Plan. But as climate change threats become more dire, we know there's more to do. With this City Plan, we hope to achieve environmental stewardship that improves public health, advances the economy, and promotes social equity.

We're looking at these areas:

energy resiliency

fauna river flora waste

What have we done so far? And what else must we do to make our city more **sustainable?**

Implementing our Green recommendations can achieve these overall priorities:



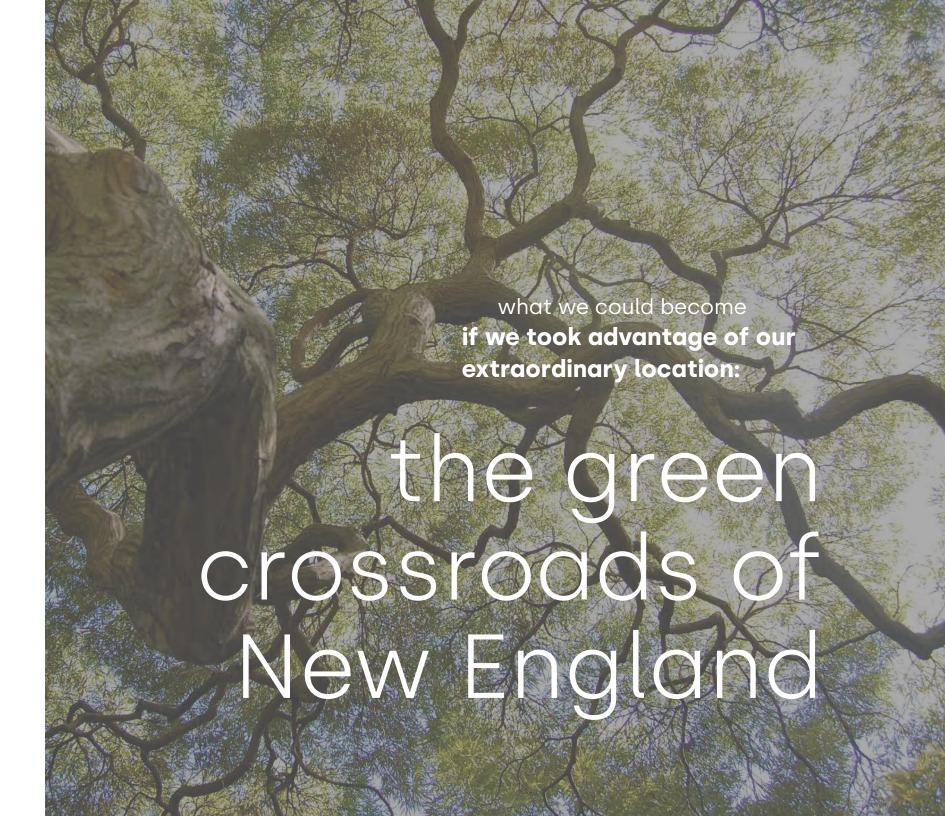






ngenuity

naturo





environment more sustainable

green400

a decade of progress since the last city plan

Together, we have forged a greener future for Hartford. Most importantly, we adopted a Climate Action Plan, and the City's Sustainability Office is coordinating efforts to realize its aims. At right, we highlight a few other actions that have enhanced our environmental sustainability.

We are proud to have recently earned the following recognition:



US Department of Energy SolSmartGold City



SustainableCT Silver Certification (highest rating)



Conference of Municipalities Sustainability Award



ACEEE "City to Watch," ranked #24/75 cities across the nation



Tree City USA 26 years in a row



Clean Energy Communities Silver Level



Dillon Stadium: 1st FIFA-certified organic infill turf field in the US





Connected in 2017 an 800-kilowatt fuel cell microgrid powering a Parkville school, store, and more when the grid fails.



Adopted laws in 2016 to require tree canopy coverage, establish waterway buffers, and increase pervious coverage.



Designated by US Fish and Wildlife Service as an official partnership city to advance conservation of migratory and resident birds.



Restored our relationship with the Army Corps and initiated much-needed improvements to the dikes protecting us.



Built 1 megawatt of solar on the landfill in 2014, powering City facilities in the North Meadows



Passed a law in 2011 to expand our urban forest, empower the City Forester, and create a Tree Commission.



Strategized to improve water quality and watershed management with Park Watershed & CT DEEP.



Won a RecycleCT grant and CT DEEP support to initiate a wood debris management program



Partnered with CT Green Bank on "Solar for All" and discounted solar through "SolarizeCT" for our low-income residents.



Revitalized a portion of the riverfront through a partnership between Riverfront Recapture, the City, and the MDC.



Used \$5 million grant to replace street lights and other exterior lights with LEDs, which will save taxpayers money.



Initiated pilots for composting at Billings Forge and Spanish-language recycling peer education in Frog Hollow.



ENERGY

Hartford has initiated an energy transition, with solar programs for low-income households, a new energy commission, and public building retrofits. Reducing energy consumption and expanding renewables can save money for residents and businesses alike and make buildings more comfortable.

- Retrofit 100% of City & School buildings
 Upgrading public buildings for energy efficiency and clean energy technology will save taxpayers money and improve learning and working environments.
- Require energy efficiency & renewable energy
 Revising building codes will let Hartford families (many of whom spend over 30% of their money on
 energy bills) save money and live more comfortably.
- Expand solar usage by 300%

 Fast-tracking solar permits, expanding access to "Solar for All," and ramping up business participation in the C-PACE financing program will help Hartford meet its energy targets.
- Develop at least 10 megawatts of clean energy
 Using the energy improvement district and private entities to develop significant clean energy facilities will reduce the city's carbon footprint.
- Build the best EV charging network in CT
 Increasing charging stations for electric vehicles, as required by the zoning code, will accelerate conversion to cleaner, less polluting electric vehicles.
- Replace 100% of City & School "dirty" vehicles
 Scheduling regular replacement of gas-powered cars and diesel buses with clean energy vehicles will reduce harmful emissions and get cleaner air.
- Advocate for and deploy shared solar
 Changing State law to allow shared solar, and building shared facilities, can help Hartford families living on small lots or in rental/multi-family housing save money and go green.
- Advocate to lift the State's net metering cap
 Lifting the cap on cities' energy production will make it more financially feasible for the City to
 develop and own "distributed" energy facilities that diversify sources of generation.







FAUNA

Hartford has recognized the importance of its fauna, through zoning code reforms to protect habitat and to encourage bee- and hen-keeping, among other things. Enhancing the habitat of wildlife, fish, birds, and insects can strengthen the resiliency of Hartford's ecosystems as the climate changes.

- Improve the quality of waterways and watersheds
 Reducing combined sewer overflows and polluted runoff will reduce harmful bacteria and improve
 the currently "impaired" conditions for fish and other aquatic life and wildlife.
- Restore Gully Brook
 Clearing, cleaning, and managing this Keney Park resource will restore neglected watershed habitat and enhance biodiversity within Hartford's largest forest.
- Remove obstructions in waterways

 Removing the Windsor Locks dams and adding a fish/eel ladder to the North Branch will help waterbound creatures migrate down the Connecticut and Park Rivers.
- **Prioritize pollinator gardens**Encouraging people to plant native species attractive to bees, butterflies, hummingbirds, and other pollinator species will improve the resiliency of our ecosystem.
- Identify and remove invasive pests

 Eradicating pests like the emerald ash borer and Asian longhorned beetle will protect our tree canopy and habitat for birds and animals.









FLORA

Hartford has prioritized trees, meadows, and riparian landscapes through laws like the tree ordinance and practices like low-mow designations. Enhancing these protections can help Hartford mitigate the effect of high-heat days and flooding, absorb and filter runoff, and clean our air.

- Plant and nurture 3,000 trees per year
 Increasing the number of trees, with the ultimate goal of 35% of canopy coverage citywide (now just 25%), will help Hartford mitigate and adapt to the impacts of climate change.
- Conduct phytoremediation or mycoremediation on brownfields
 Using deep-rooted plants or mushrooms that can clean hazardous waste, including heavy metals, will remediate toxic ground and groundwater, while cleaning our air.
- **Direct plantings to heat-island areas**Targeting new plantings in areas with few trees and a lot of impervious ground cover will help reduce the heat island effect and reduce energy costs for families.
- Become a model for urban forestry nationally
 Investing in a tree campaign will build on current annual benefits of our trees: \$5 million of ecosystem services, 73 tons of pollutant removal, and 3 million kWh in energy savings.
- Establish new meadows and wetlands

 Creating high-quality open space, particularly if publicly accessible, will provide recreational opportunities, enhance biodiversity, promote tourism, and enhance quality of place.
- Identify and remove invasive plants

 Eradicating multiflora rose, barberry, Japanese knotweed, garlic mustard, phragmites, cattails, reed canary grass, and other invasives can protect habitat and save ecosystems.










RESILIENCY

Hartford has begun to plan for resiliency, that is, the ability to recover quickly when problems arise. Ensuring that Hartford families and businesses are resilient during and after power outages, food shortages, drought, infestation, and other threatening conditions can ensure the city thrives.

- Identify, assess, and plan for climate risks
- Evaluating the full range of climate risks on people and properties will enable us to better plan for the future as our climate changes and natural disasters become more likely.
- Redesign our entire riverfront
 - Re-imagining the 70-year-old, 5-mile levee system will enable riparian connections, prevent the flooding of property worth at least \$1 billion, and unlock land for new development.
- Plan for food distribution during emergencies
- Incorporating the food supply into our disaster planning—and ensuring people know about these plans—will ensure that all of our residents can access food when they need it.
- Plan for flexible transportation during emergencies
- Incorporating mobility systems into disaster planning—and ensuring people know about these plans—will ensure people can move freely through the city.
- Build resilient energy infrastructure
- Constructing new "islandable" facilities, like the public-private microgrid already active in Parkville, will enhance neighborhoods' energy resiliency when the utility's power goes down.
- Advance the regional natural hazard mitigation plan
- Realizing Hartford's goals under this plan—ranging from protecting historic properties to improving drainage to protecting people and property—can improve disaster response and recovery.









RIVER

Hartford has improved water quality through sewage and runoff reductions, an artificial turf ban, stormwater management laws, rain barrel distribution, and new zoning that halts industrial uses along the River. Embracing the River as our most important natural asset can transform Hartford.

- Begin reconnecting Hartford to the River
- Sinking I-91 and moving its interchange with I-84 will catalyze sustainable riparian real estate development, improve access to recreation, and transform the city's image.
- Scale green infrastructure
- Providing an alternative to separating the combined sewer system will preserve property values, protect agriculture and landscape, and ensure cleaner water.
- Create a local stormwater utility
- Creating an entity to manage infrastructure associated with stormwater runoff will fund more sustainable improvements that will prevent pollution from draining into the River.
- Change laws to reduce rooftop runoff
- Requiring downspout disconnections, rain barrels, rain gardens, or green roofs can reduce flow and pollution to watercourses and storm drain and conserve water.
- Increase watershed stewardship signage
- Installing kiosks, storm drain markers, stencils, anti-dumping signs, and pet management signs, particularly in high-density areas, can explain human impact on the watershed.
- Participate in a regional river consortium
- Coordinating with Riverfront Recapture, 15 towns with river frontage, Army Corps, EPA, CT DEEP, and others will catalyze long-term stewardship and investment in the River.
- Make grey infrastructure a last resort
- Ensuring that utilities prioritize green infrastructure, not grey (built) infrastructure for managing water will allow natural filtration to the river.
- Implement the North Branch Watershed Management Plan
- Implementing this plan will improve riparian health of the North Branch and Gully Brook sub-basin in an area adjacent to the North Hartford Promise Zone.









WASTE

Hartford has capped its landfill, banned plastic bags, and tested new programs, with strong resident support for a cleaner future. Reversing its reputation as the region's dumping ground and innovating to manage waste can improve health and pride, while cutting costs and reducing emissions.

By 2035, we must:

• Eliminate the trash incinerator

Moving the trash facility from prime riverfront land to outside of Hartford will allow redevelopment, improve air quality, and bring resiliency.

Convert our trash system to pay-as-you-throw

Aligning the cost of sanitation services with usage will reduce the amount of waste Hartford produces overall and make us all more aware of our environmental impact.

• Collect and compost all organic waste

Composting (controlled decomposition resulting in fertilizer) on a large scale will reduce both disposal costs borne by City taxpayers and the need for incinerators and landfills.

• Recover and redistribute institutional food

Instituting food recovery and redistribution programs at retail stores, catering events, and restaurants will divert food from the trash and get edible food to those who need it.

Scale up a wood materials management program

Repurposing our woody debris for lumber, furniture, and other goods will create local jobs, divert organic matter from the waste stream, and save City taxpayers disposal costs.

• Eliminate illegal dumping

Fighting illegal dumping in a systematic way will improve the attractiveness of our city (including parks), deter other criminal activity, and inspire private property improvements.

• Eliminate illegal pollution of our waterways

Identifying and stopping illegal piped discharges and stormwater drain dumping will maintain and improve the quality of our waterways and groundwater.

• Recycle in public sites and large buildings

Making it easier for everyone to recycle will reduce both disposal costs borne by City taxpayers and the need for incinerators and landfills.

• Ban Styrofoam and plastic restaurant packaging

Ensuring recyclable or compostable food packaging by restaurants will take non-biodegradable waste out of the waste stream and help avoid contaminated food.







economy more prosperous

grow400

Hartford is a city of innovators and entrepreneurs, with some of the world's leading companies in financial services, advanced manufacturing, and healthcare. We must connect residents to career paths in our core industries, become a global center of innovation, and foster local entrepreneurship. With this City Plan, we hope to position Hartford at the center of an inclusive regional economy.

We're looking at these areas:

entrepreneurship avenues

construction knowledge development workforce

What have we done so far? And what else must we do to make our city more prosperous?

Implementing our Grow recommendations can achieve these overall priorities:

















economy more prosperous

grow400

a decade of progress since the last city plan

Together, we have set Hartford up to become the heart of an inclusive regional economy. Most importantly, we've made investments in our youth, and our anchor institutions have embraced innovation. At right, we identify a few programs, projects, and policies that have enhanced our economic **prosperity.**

We are proud to have recently earned the following recognition:







Development Project of the Year for the North Central Region 2017 Award of Excellence (Catalyst Award) Best Practices in Economic Development & Land Use Planning Law



BROOKINGS

Youth Employment Award Global Knowledge Capital





Connected over 750 at-risk youth to service projects, training, and wage-paying jobs, with wrap-around support.



Streamlined permitting, legalized makerspaces and mixed uses citywide, and eliminated costly parking requirements.



Developed places for small businesses, start-ups, and consultants seeking flexible space and a sense of community.



Worked as a region to develop a vision for identifying and retaining talent, branding, and investing in place.



Facilitated new construction and rehabilitation in all parts of the city, growing the grand list and creating jobs.



Attracted a large student population to the region through Consortium for Higher Education schools.



Opened a grant-funded office to give case management services to 150 formerly incarcerated people annually.



Remediated long-vacant brownfields sites on Homestead and in Clay Arsenal, among other sites, facilitating reuse.



Leveraged anchor institution investment to fund and promote local innovators, makers, and entrepreneurs.



Beautified and made safer several corridors, including Broad Street and Wethersfield, Albany, and Farmington Avenues.



Saw hundreds of jobs created by tech giants like Infosys, mid-size insurtech pioneers, and smaller tech start-ups.



Benefitted from coalitions improving the small business climate on Albany Avenue, Park Street, and downtown.

AVENUES

Hartford has distinct commercial corridors connecting neighborhoods to the region. Repurposing vacant and underutilized lots, investing in infrastructure, and strengthening each corridor's identity can create new economic opportunities for business owners and residents alike.

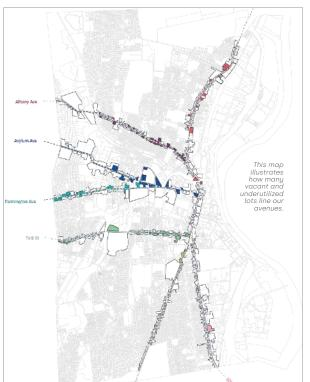
- Build high-speed communications infrastructure

 Ensuring businesses on our avenues have the latest technology will equalize access to economic opportunity and connect our entrepreneurs to the world.
- Identify nodes to focus commercial development

 Targeting commercial development (including retail, service, and restaurant uses) at specific nodes along the avenues will concentrate activity that strengthens businesses.
- Expand business improvement districts citywide

 Establishing a citywide BID to maintain and improve commercial areas, funded by small levies on property owners, will improve the attractiveness and function of our avenues.
- Use tax increment finance districts
 Catalyzing infrastructure investment through public financing through a long-term agreement will make avenues more attractive to prospective patrons.
- Develop a unified district parking plan

 Planning and creating shared parking, immediately behind the avenues, will reduce the amount of parking on the main commercial corridors and improve their visual appeal.











CONSTRUCTION

Hartford has a construction industry that is well-prepared to help build Hartford's future. Ramping up activity while ensuring local participation in projects can restore vitality to long-neglected areas of the city and keep our workforce employed.

By 2035, we must:

• Fast-track new construction projects

Creating a pre-approved infill development kit for small contractors and developers will reduce costs and approval time and will help fill out our neighborhoods.

• Incentivize rehabs of historic homes

Waiving permit fees and expanding use of tax credit programs, especially for 2- and 3-family homes, will employ more people than new construction and revive neighborhoods.

• Phase out parking lots to promote development

Using annual licensing fees, a land value tax, or other financial disincentives will stop land-banking, raise money for public works improvements, and encourage construction.

• Use local contractors in a small-repairs program

Enhancing current "maintainers" programs with vetted local contractors repairing façades for low-income homeowners will reduce blight and strengthen small businesses.

• Clean up 100 acres of brownfield sites

Remediating environmentally polluted sites through a citywide brownfield redevelopment strategy will unlock real estate development potential and clean our groundwater supply and air.

• Enforce public project workforce set-asides

Ensuring full compliance with regulations on residential workforce and local contractor participation in public projects will retain money here in Hartford.

• Advocate for amortization of detrimental uses

Gaining State authorization to amortize, or phase out, detrimental uses such as used car lots, and then phasing out such uses will improve quality of life in our neighborhoods.











DEVELOPMENT

Hartford has seen significant real estate development projects completed across the city, and there are many opportunities for more. Targeting specific areas for further investment can complement efforts already underway or planned and increase density and vibrancy.

- Build the Transformative Projects
- Realizing these projects will knit parts of our community back together physically, while helping to catalyze growth and foster a sense of unity and pride.
- Grow the grand list
- Increasing the tax base by promoting development, particularly in the opportunity, enterprise, and North Hartford Promise zones, will stabilize city finances and expand services.
- Infill, infill, infill
- Building on vacant and underutilized lots across the city will raise property values, reduce blight, and create cohesive neighborhoods.
- Strengthen the Barbour Street corridor
- Attracting new small businesses, infilling vacant lots with housing, and including Barbour Street in a citywide BID will bring vitality and stability to a long-neglected area.
- Make a "Pratt Street Passage"
- Creating a ground-level pedestrian passage through the XL Center will visually connect Union Station to Pratt Street and strengthen downtown retail commerce.
- Convert closed schools to community use
- Transforming closed school sites to senior housing, recreation facilities, and/or neighborhood-based day cares will allow intergenerational aging in place.











ENTREPRENEURSHIP

Hartford has a diverse business ecosystem filled with large anchor institutions, small businesses, and start-ups. Meeting the needs of these diverse enterprises and cultivating an innovation atmosphere will expand economic opportunities and connect Hartford to the region and the world.

- Grow innovation ecosystem in anchor industries

 Accelerating the work of Launc[H] to promote startup activity in financial services, healthcare, and advanced manufacturing will position Hartford's economy to compete in the 21st century.
- Start a Legacy Business Program
 Identifying, promoting, and over time financially supporting, Hartford's longtime community businesses will improve wealth in our community.
- Develop a pop-up to bricks-and-mortar pipeline
 Identifying spaces for temporary retail shops, such existing storefront vacancies, will allow small businesses to pilot in-person sales and revive underutilized commercial areas.
- Streamline parking logistics

 Coordinating public and private lots through standardized pricing and payment will improve user experience and boost the number of patrons at local stores and restaurants.
- Promote Hartford as the "Scale-Up City"

 Marketing Hartford as a place for people to take an idea and develop it into a business will attract new entrepreneurs to the city.
- Advocate for a State start-up relocation program

 Pushing for Hartford to be recognized as a tax-beneficial site for out-of-state start-ups will attract new businesses, jobs, and real estate development.









KNOWLEDGE

Hartford is at the center of New England's knowledge corridor, with a 37,000-student-strong college presence in our region. Embracing our status as a college town while ensuring that residents can participate in the knowledge economy can diversify Hartford's growth and attract new people.

- Brand Hartford as a college town
- Marketing Hartford as a center for knowledge within the Connecticut Valley will inspire our young people, attract talent, generate economic activity, and bring new residents.
- Strengthen the high school-higher education pipeline
- Expanding partnerships and programs between the Schools and area colleges and universities will retain home-grown talent and unlock economic mobility for our families.
- House 1,000 higher ed workers and 1,000 students
 - Partnering with regional institutions on a worker and student housing initiative will bring people to Hartford, create construction jobs, and improve our local real estate market.
- Connect colleges to advanced manufacturing growth
- Connecting high-tech manufacturers to our higher education students and resources will enable retention of innovative companies and create jobs for local students.
- Retain college students in the region
- Engaging college students in local events, activities, and civic life in order to retain them within the region will boost economic activity and increase population density.
- Attract independent research institutions
- Targeting recruitment for independent research institutions (as Farmington attracted Jackson Labs) will diversify our knowledge sector.
- Prepare youth for college and careers
- Arming our high-school-aged population with skills and knowledge needed for them to succeed in higher education and in the workplace will improve health and economic outcomes.









WORKFORCE

Hartford has a highly-educated, stable regional workforce, and many capable but un- or under-employed people. Equipping residents with new skills and building a better training-to-jobs pipeline will promote the dignity and economic self-sufficiency of our community.

- Sustain and expand the Youth Service Corps
 Expanding this successful program will give hundreds more young people career training and pathways to build the lives they want.
- Scale up a multi-employer apprenticeship program
 Funding apprenticeship programs in growing industries will connect our residents, including our Second Chance workforce, and put them on a path to long-term economic security.
- Scale up internship programs in growing sectors

 Bridging the gap between growing firms and local talent through paid internship programs like the
 Technology Talent Bridge will create a talent pipeline for local youth.
- Support college and career readiness on a continuum

 Ensuring that schools offer personalized pathways that support blended learning, leading to career certifications and credentials aligned with industry demand, will diversify pathways for our youth.
- Connect residents to tech sector opportunities

 Training in artificial intelligence, cybersecurity, and blockchain will employ residents and accelerate anchor industries: manufacturing, health care, and finance/insurance.
- Support and provide access to child care
 Finding partners to subsidize prospective child care facility operators and parents seeking work will increase child care options for local families and remove a barrier to job access.
- Shift adult education to contextualized training

 Complementing changes in higher ed with a shift to supported, contextualized adult education will enable our residents to compete for jobs in industry growth sectors.
- Support "return to work" programs and policies

 Aiding formerly incarcerated persons to return to work will reduce recidivism and provide our

 Second Chance community with the chance to start a new life.









community more equitable

live400

Hartford is full of active neighborhoods and institutions. We must forge better connections between people and available resources - and between people across neighborhood and city boundaries. With this City Plan, we hope to ensure equitable and affordable access to a high quality of life and to protect the dignity of all of our residents.

We're looking at these areas:

food safety health schools

housing social services

What have we done so far? And what else must we do to make our city more equitable?

Implementing our Live recommendations can achieve these overall priorities:



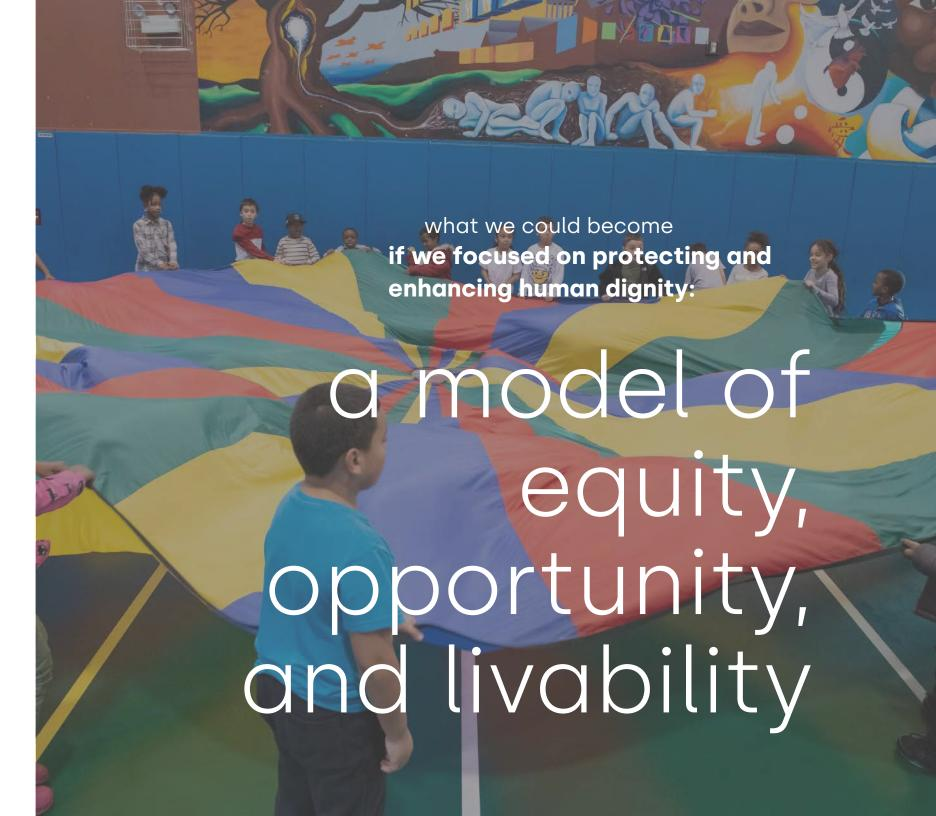














community more equitable

live400

a decade of progress since the last city plan

Together, we have improved quality of life in important ways. Most importantly, we have coordinated services for our most vulnerable populations established new strategies to tackle blight. At right, we call out some recent progress that enhances our community's sense of **equity**.

We are proud to have recently earned the following recognition:







Awards from President Obama for police officer & librarian



One of 270 worldwide fire departments



network

Great Schools College Success Award for University High



Consumer Choice Award for Hartford Hospital



US News & World Report Best Children's Hospital for CCMC



PRISM Award for St. Francis Hospital Nursing





Permitted housing (including micro-units) as of right, accessory dwelling units, and transit-oriented development.



Built the local food economy with markets taking SNAP benefits and gardens hosting Hartford resident producers.



Adopted a "District Model of Excellence" plan prioritizing strong neighborhood schools and quality education for all.




Increased the number of police and fire recruits and attracted the most diverse classes ever—better representing Hartford.



Pioneered a streamlined effort among many providers of services to help house and serve the most vulnerable.



Created a City office dedicated to blight, enforcement, and redevelopment, which helped get properties fixed up.



Started the state's first land bank, to accelerate blight remediation and get properties in the hands of caring owners.



Saw major expansions by two hospitals and expansions of care and clinical services in neighborhood facilities.



Harnessed enthusiasm for our neighborhoods through volunteer clean-ups, tree plantings, and blight-fighting work.



Adopted zoning code in 2016 that encourages urban agriculture, including beekeeping and henhouses.



Broke ground for a \$34 million, 65,000 SF transformation of a Promise Zone site into a vital community hub.



Developed the Hartford Youth Scholars and Hartford Promise, which reward young people who achieve academically.

live400

FOOD

Hartford has been a leader in food policy and practice for decades. Ensuring that no one goes hungry, and that everyone has fresh, healthy food, can facilitate better health, productivity, and well-being, while a strong and interconnected food economy can make local growing economically viable.

By 2035, we must:

• Attract new grocery stores

Creating density that supports new medium or large-scale grocery stores will increase accessibility to fresh, healthy food, create jobs, and improve quality of life.

• Attract new restaurants

Complementing existing offerings with new restaurants that can anchor commercial areas and secure Hartford's reputation as a regional food destination.

Facilitate indoor commercial farming

Ensuring year-round production of fruits and vegetables through targeted recruitment, easy permitting, and incentive programs will bring jobs and a new economic ecosystem.

Revitalize or move the Regional Market

Increasing utilization of this little-known wholesale market, including by making it walkable and connected, will improve access to fresh foods and enhance the user experience.

• Increase Schools' local food sourcing to 50%

Establishing a Hartford-County-grown sourcing program for Schools will help local farmers scale up, keep money in our economy, and maximize local food production.

• Earn a reputation for vegetarian and sustainable cuisine

Reducing red meat consumption and promoting plant-based cooking, features consistent with many local ethnic cuisines, will improve health, generate tourism, and reduce carbon impact.

• Develop a front-yard fruit and nut tree program

Aligning our ambitious tree planting goal with a program focused on accessible fruit and nut trees will combat food insecurity while providing shade and cooling.

• Coordinate and consolidate food production

Organizing community gardens, school gardens, and other local agricultural programs under one umbrella will facilitate streamlined food production in Hartford.

• Coordinate and consolidate food pantries

Providing food in more prominent locations, including sites near hospitals and community colleges, will ensure food gets into the hands of those who need it.









HEALTH

Hartford has nationally-known hospitals, community health clinics, and professional training programs. Developing new and consolidated wellness programs in underserved areas and publicizing available services can connect people to the healthy future they deserve.

By 2035, we must:

• Reduce rates of preventable disease

Offering quality housing, transportation, and food options to all will reduce our high rates of diabetes, heart disease, dementia, hypertension, depression, and asthma.

• Engage anchor institutions in wellness efforts

Connecting anchor institutions like colleges and hospitals to citywide efforts community development will improve residents' well-being and support healthy neighborhoods.

• Build a North End wellness center

Creating a wellness center encompassing agriculture, naturopathy, and ecology will improve health outcomes in an underserved and statistically unhealthy neighborhood.

Pioneer treatment of toxic stress

Treating endemic toxic stress resulting from exposure to violence, poverty, insecurity, and substance abuse will improve education, employment, and overall well-being of residents.

• Recognize solastalgia as a growing crisis

Taking and publicizing local environmental action can combat solastalgia, which is the psychic pain of climate change, and which is a growing mental health concern.

Increase education about sexual health

Expanding fact-based knowledge about sex will reduce teen pregnancies, foster healthy relationships, and reduce the incidence of sexually transmitted disease.

• Decrease the number of lead-affected children by 25%

Expanding the lead abatement program and enforcing the housing code to ensure necessary remediation will improve learning, social and economic outcomes for our families.

• Eliminate overdose deaths

Incorporating evidence-based drug prevention programs in schools and community centers will stem this health crisis, which has hit Hartford very hard in recent years.

Achieve HIV Getting to Zero

Stopping HIV infections and AIDS-related deaths, while de-stigmatizing HIV, will enable Hartford to track state and national goals to end this epidemic once and for all.

• Expand home visitation

Providing home visitations to families with young children, prenatally to age five, who need or request such services will prevent trauma and improve long-term health outcomes.









HOUSING

Hartford has a zoning code that favors housing of all types and leads the state in housing affordability. Promoting owner-occupancy, building new housing, and improving housing quality can enhance health outcomes, give families better choices, and foster a sense of well-being.

- Make "No More Slumlords" a reality
- Enforcing the code will improve housing quality by reducing mold, lead, infestations, and other hazards, will improve the health of our families, and will prolong buildings' usable life.
- Advocate for a more equitable region
 - Helping suburban towns see benefits in opening their borders to residents of all socio-economic backgrounds will deconcentrate poverty and improve opportunity for all.
- Build 5,000 new housing units
- Filling in vacant and underutilized lots with housing, and converting factories to residential use, will enable the 10% density increase we need to enliven every neighborhood in the city.
- Repair and maintain aging housing stock
 - Expand the Promise Zone maintenance program, with vetted local contractors repairing façades for low-income homeowners, will improve energy efficiency and aesthetics.
- Weatherize 80% of housing units
- Using utility-sponsored or private weatherization programs will reduce energy costs for families and upgrade the city's housing stock overall.
- Transform 500 properties with the land bank
 - Using a recently-created nonprofit land bank to revive vacant, blighted properties for new occupancy will improve property values and quality of life within neighborhoods.
- Convert 2,500 anchor institution workers to residents
- Partnering with anchor institutions on a worker housing initiative will forge a stronger commitment to Hartford's long-term well-being and keep dollars here at home.
- Increase homeownership by 50%
- Having more owner-occupied units, including in 2-and 3-unit buildings and condos, will improve neighborhood stability and improve financial stability for homeowners.
- Develop small-scale landlord training programs
- Educating prospective owners of 2- to 4-family homes in maintenance, rent, legal, and financial management issues will secure investments in our most common housing stock.









SAFETY

Hartford has recruited the most diverse police and fire classes ever, has made careful investments in technology to improve public safety, and has reduced overall crime in recent years. Continuing these gains and dramatically reducing gun violence will instill a sense of well-being in our neighborhoods.

- Cut gun violence in half
- Partnering with local hospitals, implementing a focused violence reduction strategy, and strengthening partnerships with local violence interrupters will make our community safer.
- Expand the Hartford Reentry Welcome Center
- Broadening the capacity and mission of the Reentry Welcome Center will help more Hartford residents successfully rebuild their lives in our community and avoid reoffending.
- Achieve Vision Zero: no road-related fatalities
- Improving education, road design, and enforcement of traffic rules will save lives, reduce injuries, and eliminate the health care, work absence, and repair cost burden on our families.
- Reduce speeds and speed limits citywide
- Reducing the rate of vehicular travel and obtaining State approval to reduce speed limits in every neighborhood (including a baseline of 20 mph) will make streets safer for everyone.
- Reduce response times for Hartford Police
- Integrating the Capital City Command Center and police dispatch operations will increase responsiveness of safety personnel and improve the sense of security in our neighborhoods.
- Diversify and locally-source public safety roles
- Continuing efforts to diversify public safety departments, hire city residents and develop a public safety curriculum in the Schools will improve our pipeline and keep money locally.
- Reduce residential structure fires by 10%
- Increasing the number of homes with smoke detectors and expanding public education will help reduce the high rate of residential structure fires in Hartford.










SCHOOLS

Hartford has a diverse array of educational opportunities for children, both within and outside the city. Promoting these opportunities, improving our neighborhood schools, and streamlining admissions to meet families' needs can improve well-being and attract new residents.

- Match State averages for grade-level performance
 Improving our neighborhood schools dramatically by investing in teachers, technology, materials, arts, and a culture of excellence will attract families to Hartford and strengthen neighborhoods.
- Ensure the lottery system is equitable and fair
 Guaranteeing that residents will be able to access excellent neighborhood schools with predictable pathways, and ensuring siblings stay together, will attract young families who prioritize certainty.
- Radically reduce the rate of chronic absenteeism
 Improving transportation for students, providing extended-day and extended-school-year programming, and increasing mental health support will increase graduation rates and opportunities.
- Match the State average 4-year graduation rate
 Improving the high school ninth grade cohort graduation rate from 71% in 2019 will ensure greater
 economic opportunities for our children.
- Improve early literacy proficiency
 Increasing rates of early literacy, particularly for the 20% of students who are English learners, will set students up for success during their schooling years and beyond.
- Ensure schools meet high environmental standards
 Remediating lead paint hazards, addressing pest and infiltration issues, and cleaning indoor air will improve academic achievement and improve working conditions for school staff.
- Aid immigrant and refugee transitions
 Observing best practices with regard to language, cultural sensitivity, and integration of new-comer
 youth will ensure that Hartford maintains its reputation as a city welcoming of all.









SOCIAL SERVICES

Hartford has the highest concentration of social services in Connecticut, which provide a safety net for many vulnerable people. Publicizing and coordinating available services can promote dignity for everyone making their way through our city.

- Audit and centralize existing social services
- Collecting and coordinating providers of homelessness, mental health, counseling, financial education, and family services will improve outcomes for users.
- Create a national model for trauma care
- Treating the endemic trauma of our residents through technology-driven wrap-around services before, during, and after crisis will buoy residents and increase social resiliency.
- Make homelessness rare, brief, and nonrecurring
- Tackling the root causes of homelessness by coordinating better with health care, housing, and transportation providers will safeguard the dignity of those without shelter.
- Adopt a housing first approach to homelessness
- Providing people with shelter, regardless of sobriety or mental health status, will transition people from the streets and enable them to receive necessary services.
- Establish financial literacy education
- Educating high schoolers and adults about matters such as establishing credit, managing a bank account, and taking out a loan, will ensure better choices and enable financial security.
- Support undocumented residents
- Making good on our sanctuary city declaration by providing parallel local programs (in housing, for example) to undocumented residents will help us create a more just society.
- Create safe spaces for the LGBTQ+ community
- Ensuring that LGBTQ+ individuals are equitably served at City, School, and private facilities, including temporary shelters, will ensure fair treatment and enhance dignity.
- Network immigrant/refugee services
- Coordinating faith-based, ethnic/cultural, and public entities will support families transitioning to Hartford by providing complementary support to meet their specific needs.







transport more mobile

move400

Hartford is a densely-populated city which is prioritizing good bus, rail, bike, and walking infrastructure. To grow and promote social equity, we must prioritize walkers, transit riders, and bikers over drivers. Doing so will reduce greenhouse gases, improve public health, and save families money. With this City Plan, we reenvision the transportation system connecting people within Hartford and to the region.

We're looking at these areas:

airports rail biking roads walking buses

What have we done so far? And what else must we do to make our city more mobile?

Implementing our Move recommendations can achieve these overall priorities:

















transport more mobile

move400

a decade of progress since the last city plan

We have begun to re-imagine Hartford's transportation system. Most importantly, we have adopted citywide policies and plans that focus on equity and prioritize the needs of the 32% of households without cars. At right, we briefly describe a few recent improvements that have enhanced our transportation **mobility.**

We are proud to have recently earned the following recognition:







Walk Friendly Community Silver



Bradley Airport 5th Best Airport in US



Capitol Region Council Sustainability Award



Urbanism Award



Transformative Zoning Code Award



Passed a law in 2016 ensuring that Hartford streets will protect the safety of bikers and walkers, not just drivers.



Adopted Hartford's first-ever bike plan, which identifies specific street improvements to enhance safety and equity.



Adopted in 2016 new zoning rules to reduce car parking, require and incentivize bike parking, and create better streets.



Updated protocols for reporting issues, repairing infrastructure, and plowing streets after snowstorms.



Created districts in 2017 near CTfastrak to spur development that will reduce vehicle miles traveled.



Adopted first-in-the-country citywide rezoning that frees up land for development and reduces impervious paving.



Connected two major parks with cultural and natural assets, and re-scaled the public realm to humans.



Improved terminal quality, service frequency, international routes, and accessibility of our commercial airport.



Outpaced ridership projections for regional bus-rapid transit system, with expansion expectations.



Opened frequent, lower-cost commuter rail service between Springfield and New Haven to more riders than expected.



Added new crosswalks, centerline signs, and flashing beacons, and better enforce winter snow and ice clearing.



Offered bike safety and repair courses through groups like BiCi Co. and Catholic Worker House.



AIRPORTS

Hartford has easy access to an award-winning commercial airport and has questions about a secondary airport within city limits. Improving connections to Bradley while seriously re-evaluating Brainard can ensure Hartford maximizes benefits from these resources.

- Expand service to Bradley Airport
- Promoting national and international non-stop routes will attract new investment, boost corporate travel, expand the tourism economy, and connect our residents to the world.
- Realize current expansion plans at Bradley
- Extending services, adding taxiways, building a new terminal, completing the ground transportation center and improving air cargo capabilities will improve user experience.
- Enhance links to and from the airport
- Linking directly to the Windsor Locks train station, considering Griffin line passenger service, and increasing service and speed of the airport bus will make Bradley accessible to all.
- Make a decision about the future of Brainard
- Deciding the fate of this airport, used by fewer than 200 enthusiasts and some corporations, will either enhance air service significantly or facilitate real estate development.









BIKING

Hartford has embraced bicycling culture, adopting a bike plan and revising local laws to promote complete streets. Increasing safety education and expanding safe infrastructure can reduce reliance on cars by encouraging more people to take this healthy and affordable form of transportation.

- Complete 100% of our bike plan
 - Making funding and strategic decisions to build out planned infrastructure, with an emphasis on protected lanes, will enable a more affordable, accessible car alternative for everyone.
- Establish a regional bike share program
- Creating an affordable bike-share program will enable residents to access employment and recreational opportunities, reduce car use, and bring people to Hartford.
- Become the bike safety capital of New England
- Expanding access dramatically to bike safety education will ensure everyone, including children in schools and drivers, will understand the rules of the road.
- Complete our East Coast Greenway segment
- Creating off-road trails that fill in gaps on the East Coast Greenway will increase tourism to and through Hartford and enable regional bicycle commuting.
- Expand the number of bike racks and storage
- Ensuring that bikers have the infrastructure to safely store their bikes will make biking more visible and will make it easier for our community to choose this alternative to cars.
- See 10% of workers commute with bikes
- Increasing the number of people who use bikes to get to work will reduce the number of cars on the road and improve our air quality and health.
- Encourage riverfront commuting by bike
- Connecting trail systems north and south will make it possible for residents of Hartford and the region alike to bike to work along the riverfront.











BUSES

Hartford has the highest concentration of bus lines in the state, and usage among residents is high. Improving user experience, expanding the frequency and location of service, and attracting new riders can encourage additional investment in the system and can improve transportation resiliency.

- Update routings and schedules
- Reflecting current development, working hours, and travel patterns, including creating cross-town routes outside of downtown, will better serve transit users.
- Make regional bus transportation free
- Following the lead of other American cities in making buses free will attract new riders and inspire improvements in frequency and location.
- Designate and fit out bus-bike corridors
- Identifying one or more avenues, such as Farmington shown in right bottom image, to limit private car access but allow buses, bikes, scooters, and pedestrians can support local businesses and improve density.
- Expand CTfastrak north-westward and eastward
 - Expanding rapid bus service will open up jobs and opportunities for Hartford residents and better connect surrounding communities to our city.
- Create bus-only lanes and bus-priority signals
- Making bus rides faster and smoother, with appropriate enforcement, will demonstrate a priority of transit users over people driving private vehicles, which promotes social equity, and will encourage ridership.
- Distribute free and subsidized transit passes
- Giving school-age children and senior citizens free all-transit passes, and City workers subsidized passes, will take cars off the road and make bus and rail travel more affordable.
- Add 100 well-maintained smart bus shelters
- Deploying safe, well-lit bus shelters, equipped with handsome wayfinding maps, along busy transit routes will make riding the bus more comfortable during all types of weather.
- Use on-demand technology for specialized transit
- Using the latest in technology will improve responsiveness of paratransit (individualized rides) and save taxpayers money.







RAIL

Hartford has a busy rail line that moves riders through New England and beyond. Expanding service can get cars off the road, unite our region, encourage tourism to Hartford, and create economic opportunities for our residents and business owners.

By 2035, we must:

• Facilitate high-speed rail

Relocating our downtown Union Station and straightening the tracks that pass under I-84 headed northward will eliminate the S-curve that hinders high-speed rail in our region.

• Advocate for regional high-speed rail

Building rail that connects Hartford to New York and Boston in as little as an hour will increase Hartford's attractiveness as a business or living destination.

• Transform Union Station to a multi-use venue

Making significant improvements to make Union Station a multi-use arrival point for the city will increase pride, revive a historic asset, and better welcome visitors.

• Explore options for the Griffin Line

Reviewing possibilities for passenger rail, bus rapid transit, or biking in this freight corridor will yield information that may improve access to neighboring towns and Bradley Airport.

• Improve rail freight lines


Making improvements for heavy rail, in places like the Windsor Locks station and the Enfield river bridge, will increase usability and take polluting trucks off the roads.

• Integrate rail and bus transportation apps

Providing a seamless experience for riders of Hartford Rail, Amtrak, and CTtransit can make public transportation more appealing and less confusing.

• Build a new North End train station

Creating a new station within the North Hartford Promise Zone and rezoning the area for transitoriented development will create new economic opportunities in an underserved area.









ROADS

Hartford has a dense road network that has been upgraded in some places to accord with a recently adopted complete streets policy. Reshaping the road network to achieve our vision of multi-modal, safe transportation will recapture this public land for everyone.

By 2035, we must:

• Adopt and implement a complete streets plan

Envisioning and creating a road network that serves calms traffic and users of all modes and abilities, like a Washington Street re-imagining at bottom right, will improve equity, safety, and mobility.

• Begin construction on a highway overhaul

Sinking I-91, down-sizing I-84, and moving their interchange will give us a once-in-a-century chance to reconnect to the River, reunite neighborhoods, and free land for redevelopment.

• Upgrade the unimproved "trident" intersections

Improve the Asylum/Farmington, Terry Square, South Green, Maple/Franklin, and Albany/Main intersections, identified in prior planning, will improve conditions for all users.

• Create green streets

Designing streets to reduce and clean runoff will reduce the heat-island effect of excessive asphalt and beautify the public realm with landscaping and trees.

• Require large businesses to manage cars

Ensuring that the top 10 employers, and employers over 50 people, significantly reduce employees' single-occupancy vehicles will clean the air and support non-car transportation.

• Have 25 car share stations across the city

Building car share infrastructure will reduce the need for single-occupancy vehicles and provide flexible transportation for the 25% of residents who do not own cars.

• Improve road maintenance

Using technology to ensure prompt attention to potholes and sinkholes, common in cold-weather urban areas, will reduce damage to private cars and smooth traffic flow.









WALKING

Hartford, at just 18 square miles and with lots of interesting architecture, is naturally walkable. Connecting a network of safe paths and upgrading sidewalks and crosswalks can inspire people to enjoy Hartford's sights and to engage in the healthiest and most affordable form of transportation.


- **Upgrade walking infrastructure citywide**Investing in better-maintained, Public Rights of Way Accessibility Guidelines-compliant ramps, sidewalks, and crosswalks will make being a pedestrian more comfortable.
- Implement Safe Routes to Schools

 Establishing safe pathways to each neighborhood school, and prioritizing improvements on Safe
 Routes over other streets, will protect our children from preventable injuries and death.
- Reduce waits and crossing distances for pedestrians

 Shrinking the time required for pedestrian crossing road intersections by bumping out curbs and allowing concurrent-phased signaling will make walking safer and more convenient.
- Expect all sidewalks to be cleared of snow

 Enforcing and educating owners about the sidewalk-clearing law will change social norms and improve safety for walkers and the mobility impaired.
- Install comprehensive wayfinding signage

 Creating a coherent and creative way of pointing walkers to key cultural assets will improve connectivity, recognize Hartford's inherent walkability, and increase neighborhood pride.
- Revive and expand Keney Park's trails
 Clearing and publicizing the historic trails and adding a new Gully Brook trail will create opportunities for recreation and appreciation of the largest municipal forest in Connecticut.
- Build the North Branch Blue Hills Trail
 Realizing this long-shelved proposal for a trail, bridge, outdoor classrooms, and habitat
 enhancements will provide 4,000 feet of a nature trail from a university to Albany Avenue.
- Build a trail south of Homestead Avenue
 Facilitating public access to a long-neglected City-owned area will bring environmental education to
 an underserved part of Hartford, from Albany Avenue to Asylum Avenue.
- Connect walkers to the Connecticut River
 Ensuring safe, accessible paths from the South End, North End, and downtown to the River will provide equitable access to this important recreational asset and existing trails.











culture more vibrant

play400

Hartford's greatest strength is its exceptional and diverse artistic, cultural, historical, and recreational assets. We must be proud of our city and welcome others to enjoy it, and we must ensure people can connect with each other across all four seasons. With this City Plan, we aspire to become the most accessible and vibrant small city in New England.

We're looking at these areas:

arts parks culture sports history tourism

What have we done so far? And what else must we do to make our city more vibrant?

Implementing our Play recommendations can achieve these overall priorities:





















culture more vibrant

play400

a decade of progress since the last city plan

Together, we have built our reputation as a vibrant arts community. Most importantly, we have invested in programs that give residents access to arts and culture. At right, we briefly describe a few recent improvements that have enhanced our cultural **vibrancy**.

We are proud to have recently earned the following recognition:



Best Minor League

Stadium Award





BRARY OF CONGRESS

Literacy Award for Hartford Public Library



Top Innovator for

Hartford Public Library



Prize for drama for Hartford-Stage premiered play MacArthur Foundation

18 Genius Grants to Real Artways-featured artists

Golf Inc.

Renovation of the Year: Keney Park Golf Course





Featured a gallery featuring local artists, teen media and all-ages arts classes, and free tickets to other cultural assets.



Co-branded our largest public events, attracting more people with corporate assistance and regional cooperation.



Welcomed the Yard Goats and Hartford Athletic to complement existing semi-pro, college, and high school teams.



Offered Hartford residents free membership to the country's oldest art museum, creating a model for other venues.



Launched numerous, long-stalled capital projects, from Colt Park to Keney Park, through the Parks Trust Fund.



Attracted thousands to Hartford with a citywide celebration of hundreds of local visual artists using all media.



Hosted outdoor events like ice fishing in Keney Park, Winterfest downtown, and the Art Sled Derby in Elizabeth Park.



Created an arts commission and positions for a city storyteller, troubadour, flow artist, earth artist, poet laureate, and commentator.



Saw Hartford's community enriched by new diaspora communities from Asia, Africa, and Latin America



Boasted the largest number of sites listed on registers of historic places per capita of nearly any American city.



Initiated the state's second National Park Service-managed site, expected to catalyze further development.



Grew college art and architecture programs and hosted the region's artsthemed public schools.

ARTS

Hartford has the finest small-city arts scene in New England. Scaling up support for artists, galleries, theaters, manufacturers, and other arts-focused businesses will generate economic activity and improve our city identity, and investing in arts districts will enable synergistic growth.

- Unify our regional arts network
- Strengthening regional cooperative action, through a passport program or multi-day city passes, will spur investment, attract visitors, and highlight our artistic identity.
- Create a network of free and affordable venues
- Identifying places where artists and performers can practice and perform will support the local arts community and inspire creativity across Hartford neighborhoods.
- Activate public space with art
- Using art (including lighting) to enliven blank walls and vacant spaces, especially underpasses like I-84 and I-91, will improve safety and foster Hartford's identity as a center for creativity.
- Enhance downtown arts assets
- Connecting existing performing and visual arts through coherent place-making, including on vacant land near the Bushnell Theater, will boost the grand list and increase visitation.
- Recast Parkville as an arts and innovation hub
- Building on organic development in Bartholomew Avenue to return the area to its creative and manufacturing roots will attract artists and others.
- Reinvigorate the Artists' Collective
- Partnering with local philanthropic entities and others to ensure that the Artists' Collective fulfills its mission of arts education will help cultivate Hartford's extraordinary local talent.
- · Co-locate an arts high school with amenities
- Locating an arts high school near galleries, theaters, or similar venues will connect students to their chosen industry and create apprenticeship opportunities.
- Create an artist relocation program
- Packaging and marketing live-work studio space to artists priced out of nearby large cities will improve the diversity and quality of our art scene.









CULTURE

Hartford has the richest and most diverse culture in Connecticut. Highlighting our culture—recognized in our surveys as one of Hartford's biggest assets—will cultivate a sense of pride, attract tourists, and direct growth to our many events, venues, and small businesses.

- Become the state's live music capital
- Creating a walkable network of venues will support local businesses, create opportunities for musicians, and make Hartford an attractive destination.
- Support the North Main Street culture corridor
 - Enhancing the streetscape and small businesses in the West Indian Social Club and Fuller Brush area will improve the function and cohesion of this thriving area.
- Coordinate our cultural festivals and parades
- Marketing jointly the city's large-scale events—from 3 Kings Day to Jerk Festival to St. Patrick's Day Parade—will increase civic pride and inspire crossing cultural lines.
- Promote Hartford as a "Four-Season City"
- Scaling up seasonal events like Nightfall, the Art Sled Derby, and Winterfest will encourage residents to get outside and for visitors to see Hartford as a year-round destination.
- Market our restaurants and food establishments
- Promoting our delicious and diverse culinary offerings, when combined with the Legacy Business Program, will support small businesses of all backgrounds and draw visitors.
- Appoint a nightlife ambassador
- Identifying a person who navigates noise, safety, and traffic issues associated with nighttime activities will smooth neighborhood tensions and facilitate healthy entertainment.
- Fund and enhance the libraries
- Investing in the facilities and programs of the libraries will facilitate learning and expression of culture for people of all ages and abilities, including immigrants and youth.
- Expand outdoor dining
- Encouraging cafes and restaurants to provide outdoor seating areas, and relaxing permitting, will enliven our sidewalks and public realm.











HISTORY

Hartford has the most impressive stock of historic buildings of any Connecticut city and protects this heritage with a robust preservation ordinance. Celebrating our distinctive neighborhoods can drive investment, attract new people, and tell the story of Hartford over hundreds of years.

- Design and install interpretative signs/markers
- Highlighting millennia of history through tangible and/or tech-ready markers will educate residents and draw tourists eager to connect place to the past.
- Survey sites for eligibility for historic designation
- Listing more sites on local, State or National registers of historic places will allow owners to access financial assistance for rehabilitation and promote pride.
- Implement a deconstruction ordinance
- Requiring property owners to dismantle a building instead of demolishing it will protect our character-defining older buildings from blight and needless demolition.
- Capitalize on Coltsville's national prominence
- Opening the state's first National Historical Park and building a business and tourism ecosystem around it will increase Hartford's potential for tourism-based growth.
- Develop street theater, storytellers, reenactors
- Facilitating storytelling, in the city of Mark Twain, will give Hartford a unique edge in tourism and encourage people of many different backgrounds to personalize the past.
- Advocate for historic place financing
- Protecting and expanding public tax credits and tax deductions, and private investment in historic places, will help us protect our unique sense of place.
- Develop next-generation walking tours
- Establishing a series of tech-connected walking tours, in every city neighborhood, will situate history in its present-day physical context.
- Enable history's return to school curricula
- Teaching history and social studies, including Hartford-specific topics, will inspire young people to see themselves as part of our city's rich continuum.









PARKS

Hartford has a remarkable legacy of beloved parks, many designed by native son Frederick Law Olmsted and his proteges. Investing in infrastructure improvements and maintenance and cultivating new supporters will improve park quality, increase use, and ensure the legacy endures.

- Construct 100% of the parks plan
 Implementing the vision of the 2014 Capital City Parks Plan will improve user experience, increase visitation, and facilitate sports and recreation.
- Create a citywide parks conservancy
 Generating enthusiastic private support for the entire park system will offset public funding reductions and reduce disparities among the quality of specific parks.
- Modernize reservations and information systems
 Improving public interface—from basic information about hours or events to reserving spaces or facilities—will make parks more accessible and better used.
- Use park rangers to patrol and maintain parks
 Ensuring a high standard for safety and landscaping will attract more visitors, investment, and care for our parks.
- Create a North Cove along the Connecticut River
 Building a center for active riverfront recreation of many kinds, as shown at top right, could create a regional asset that connects boaters, walkers, and bikers to existing trails and to Keney Park.
- Consider plans for a botanical garden
 Reviewing a proposal for a conservatory and herb garden in the westernmost area of Colt Park will
 help generate ideas for complementary uses to the playing fields and national park.
- Build at least 3 dog parks in the city

 Developing dog parks in Keney, Pope West, Pope—Bankside Grove, or Porter Parks, Charter Oak

 Landing, or other sites will address a recreational need for dog lovers citywide.
- Enliven the water's edge with dining and entertainment

 Drawing people to the Connecticut River by providing sustainably-designed eating and entertainment places will add round-the-clock vitality to key nodes along this important resource.









SPORTS

Hartford has a history of achievement in sports, from basketball and football pros to boxing champion Willie Pep. Building, improving, and publicizing sports infrastructure and streamlining management of sports resources can build confidence of our youth and make everyone healthier.

- Promote Hartford as a "Sports City"
- Marketing and connecting the Yard Goats, Hartford Athletic, Wolf Pack, college teams, and others will help us capitalize on existing investments and instill a sense of pride.
- Build a new, large recreational center or centers
- Providing residents with low-cost access to a competitive indoor track and field venue and basketball courts, usable for tournaments, will improve health and draw people to Hartford.
- Extend hours for recreation centers
- Ensuring that recreation centers remain open regularly after hours will keep kids out of trouble and create free access to pools, courts, and exercise equipment.
- Systematize after-hours openings for school facilities
- Ensuring that the public, including youth and seniors, may access recreational facilities in every neighborhood after hours will provide alternate venues for healthy, supervised activities.
- Expand professional sports
- Adding track and field, boxing, and other exhibition sports venues will complement existing venues like the Yard Goats Stadium and Dillon Stadium, and attract new people.
- Make Hartford a cricket destination
- Expanding and improving cricket facilities in Keney Park could position Hartford as a regional hub for one of the world's most popular sports.











TOURISM

Hartford has architecture, history, parks, arts, culture, sports, and museums that would be the envy of any similarly-sized city. Creating a coherent tourism strategy that highlights our diverse assets will draw people, drive investment, create service jobs, and foster a love of our great city.

- Create a regional tourism agency
 Initiating a convention and visitors bureau or tourism agency, possibly member-based, will bring new people (including from overseas) and new investment.
- **Develop a "host city" culture**Promoting and training for a welcoming, multi-lingual approach for tourism-oriented businesses and institutions will encourage first-time and repeat visitors.
- Develop a targeted core message to market the city

 Refreshing our marketing identity will promote and expand arts, cultural, and heritage tourism,
 attract new people, and change perceptions of Hartford.
- Modernize the XL Center for financial sustainability

 Updating the city's largest sports and performance venue (including the Pratt Street Pas-sage) will attract more events, generate activity for local businesses, and instill civic pride.
- Run a city flag competition

 Allowing everyone to participate in making a new symbol for our city—to replace the current flag with the City motto—will create a new visual identity.
- Establish an integrated digital search presence
 Implementing a strong digital presence on search engines and general websites will attract new residents and business owners.









- timeline
- public participation
- research
- prior plans
- hartford 400



(PARKS + RECREATION) -WE MUST TAKE CARE OF GREEN SPACES + the ENVIRONMENT

WE MUST COME TOGETHER ON a REGION!

MATTERS : GROWTH Lead Jo GROWT

100

-THER

AND P

how wi

ARTS + CULTURE

VIBRANT COMMUNITY

MORE IDEAS NEEDED to REALLY SUPPORT OUR NEIGHBORHOODS

So many of our kids ARE HOMELES

ADVOCATE for OUR KIDS -

COULD THERE BE A STIPEND

FOR PARENT AMBASSADORS

hartford parent university

p. 58

IN'T ACCESS

ACIAL QUOTA!

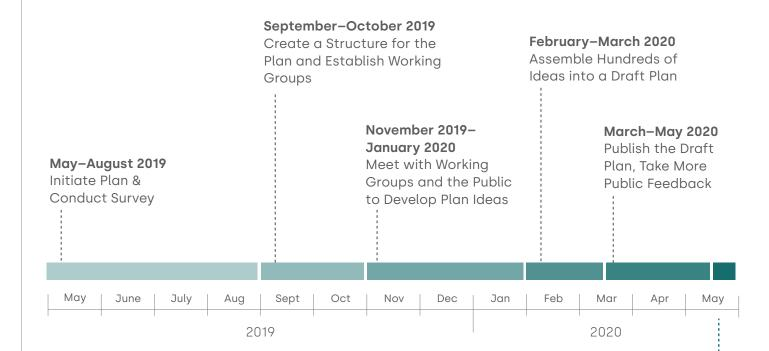
Timeline

The Planning and Zoning Commission was proud to develop an inclusive process to initiate, draft, and adopt this City Plan. We started a year ago, in May 2019, when we began discussions at our meetings and decided to develop a survey to develop initial priorities.

During the fall, we created a structure for the Plan and established Working Groups, including a diverse cross-section of people. We also started getting feedback from open public sessions, meeting with nearly 2,200 people in the process. In early 2020, we assembled the draft Plan, discussing it at our public Planning and Zoning Commission meetings. We circulated a draft Plan to the public in March, and we held more public sessions and an official public meeting. The Commission adopted the Plan on May 12, 2020, at a virtual meeting (pictured with members and staff at right) to ensure safe social distancing during the COVID-19 pandemic.

On the following pages, you can read more about our survey, Working Groups, public input sessions, and research.







May 2020 Adopt the Plan and Celebrate!

Public Participation

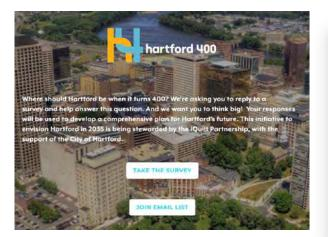
Fostering inclusion and conversation

We started by assessing public priorities through a citywide survey.

The Planning & Zoning Commission kicked off the planning process in May 2019. Between June and August, together with Hartford 400, we distributed a 25-question web-based survey which yielded 898 responses.

Lessons from this survey are embedded throughout this City Plan. Perhaps the biggest surprise to us was the answer to the mandatory, single-response question, "What is Hartford's greatest strength?" Respondents were given 8 choices. Fully 39% chose "arts and culture" as our greatest strength, and an additional 27% responded with "diversity." That response inspired us to structure the City Plan to devote one-fifth of the content to "Play," including arts and culture.

We also asked questions about housing, retail, and transit. And we asked: "What the one word you want people to use to describe Hartford in 2035?" The answers, shown in the word cloud, were striking: vibrant, thriving, attractive, and fun, among others.



| How can we improve transit? | | Does Hartford nee retail? What kind? | | What type of housing does Hartford need? | | | | |
|------------------------------|-----|---|-----|---|-----|--|--|--|
| Berrer bus service | 42% | Book stores | 52% | Single Family Hames, Detached/Free-standing | 21% | | | |
| Betler mil sérvice | 50% | Clothing stores | 58% | Single Family Homes, Townhouses | 41% | | | |
| Better roads | 57% | Convenience stores/bodegas | 23% | Multi-family Rentals | 28% | | | |
| like lanes | 47% | Electronics stores | 17% | Multi-family Condos | 30% | | | |
| Eike parking | 34% | Grocery stores | 83% | Senior Housing | 22% | | | |
| inforcement of parking rules | 33% | Big Box stores | 24% | | | | | |
| More parking lats | 17% | Hartford doesn't need stores | 4% | | | | | |





Public Participation

Fostering inclusion and conversation

Including everyone, and making everyone feel included, was central to the process of developing this City Plan.

Inclusivity will be central to determining our chances of seeing it happen.

That's why the Planning & Zoning Commission initiated the largest and most all-encompassing visioning effort seen in Hartford to date.

During the process, we developed a survey completed by 898 people, held more than 50 meetings with nearly 1,300 people, and received web comments from dozens of people. We convened four Working Groups, which consisted of 85 people meeting to discuss specific issues in depth. We more than doubled the number of people engaged during the last City Plan.









Public Participation

Fostering inclusion and conversation

We met people where they were. Literally.

We visited with middle schoolers, the Youth Service Corps, Obama Fellows, university students, young professionals, business leaders, families, advocates, and seniors at both of Hartford's senior centers. We visited seven City commissions, and we held an open meeting with all City commission chairs. We incorporated priorities from every City department. We met with the leadership of both school systems that operate in Hartford, as well as City Council members and State officials. And we even talked with people who live outside city limits, but within our Connecticut Valley region.

We're proud of our efforts, and we can truly say that this is Hartford's plan.










Research

Relying on data and facts

Underlying this City Plan is a massive volume of research.

We tried to write this Plan in a way that did not overburden readers with statistics and text. But in developing the ideas, we consulted with a wide range of reputable sources. We pulled demographic data from the Census Bureau, the American Community Survey, the Connecticut Department of Labor, AdvanceCT, and a range of local and regional nonprofits.

We probably relied most heavily on the Greater Hartford Community Wellbeing Index, from Data Haven. City staff and local institutions (including the hospitals) worked with Data Haven to vet the information in the Index. The statewide data coordinator from Data Haven gave three presentations to City Plan Working Groups about the Index, which synthesizes dozens of sources of information. We recommend this resource to anyone who wants a careful review of all the factors that contribute to our community's well being, including its economic, transportation, food, and physical security.





Research

Relying on data and facts

On this page and the next, we have pulled a few charts from the Data Haven Community Well-Being Index. They illustrate some key information about Hartford as it relates to the region, state, and nation.

From a high of 177,000 in 1950, Hartford's current population now hovers around 125,000. It has decreased by 11% since 1990. Our region has fared better, increasing its population by 7% over that same period. Interestingly, our population is nearly a decade younger than the population of the region and state. Reversing population decline by attracting people of all ages to live in all Hartford neighborhoods is a critical priority of this City Plan.

Population and growth

POPULATION IN GREATER HARTFORD AND TOWNS, 2017

| LOCATION | POPULATION 1990 | POPULATION 2017 | POPULATION PERCENT CHANGE, 1990 TO 2017 | DENSITY, 2017 POP. PER SQ. MI. | MEDIAN AGE 2000 | MEDIAN AGE 2017 | CHANGE IN MEDIAN AGE |
|------------------|--------------------|--------------------|--|-----------------------------------|--------------------|--------------------|----------------------|
| United States | 248,709,873 | 321,004,407 | 294 | 91 | 35.3 | 37.8 | 2.5 |
| Connecticut | 3,287,116 | 3,594,478 | 91 | 742 | 37.4 | 40.8 | 3.4 |
| Greater Hartford | 910,338 | 975,902 | The state of the s | 950 | 37.2 | 40.1 | 2.9 |
| Hartford | 139,739 | 124,390 | -113 | 7,149 | 29.7 | 30.9 | 1.2 |

Population growth is not the only measure of a community's well-being. Researchers at Data Haven have carefully analyzed our collective health, satisfaction, and happiness. Using their Well-Being Index (on a scale of 0 to 1,000), we see that North Hartford Promise Zone residents score 393, while Connecticuters score 657. With this City Plan, we know we can improve these measures across the board.

DataHaven Community Index and its components by area and neighborhood

LOCAL DATA VALUES AND SCORES, 2017

| LOCATION | OPPORT- UNITY YOUTH | POV- ERTY | HIGH SCHOOL GRAD- UATES | YOUNG CHILD POVERTY | HEALTH INSUR- ANCE COVERAGE | PRE- SCHOOL ENROLL- MENT | UNEMPL- OYMENT RATE | LIFE EXPECT- ANCY | SEVERE HOUSING COST BURDEN | YOUTH- FUL LABOR FORCE | WORKERS WITH SHORT COMMUTE | MEDIAN HOUSE- HOLD INCOME | 2017 COMM. INX. |
|--------------------------------------|---------------------------|--------------|----------------------------------|---------------------------|--------------------------------------|-----------------------------------|---------------------------|-------------------------|-------------------------------------|---------------------------------|-------------------------------------|------------------------------------|-----------------------|
| United States | 7% | 15% | 87% | 22% | 90% | 48% | 7% | 78.7 | 15% | 26% | 63% | \$57,652 | 594 |
| Connecticut | 54 | 10% | 901 | 15% | 94% | 641 | 7% | 80.3 | 164 | 241 | 65t | \$73,781 | 657 |
| Greater Hartford | 5% | 11% | 901 | 15% | 95% | 654 | 7% | 79.9 | 153 | 24% | 691 | \$75,531 | 688 |
| Hartford | 8% | 30% | 73% | 431 | 894 | 624 | 16% | 77.1 | 28% | 281 | 713 | \$33,841 | 454 |
| Hartford, Central/ West | 2% | 23% | 84% | 31% | 90% | 67% | 11% | 77.8 | 21% | 294 | 70% | \$41,111 | 567 |
| Hartford, Southside/ South End | 11% | 31% | 67% | 42% | 884 | 517 | 16% | 77.2 | .32% | 27\$ | 72% | \$34,437 | #18 |
| N. Hartford Promise Zone | 10% | 37% | 72% | 51% | 90% | 784 | 24% | 76.1 | 32% | 261 | 691 | \$27,463 | 393 |

Income is an important factor in determining one's sense of well-being. Hartford's current unemployment rate is 5.6%, and household income has increased from \$28,970 in 2010 to \$34,338 in 2018. Yet half of Hartford residents still feel like they are just getting by. And nearly 60% of residents—and three-quarters of kids age 5 and under—live at or below 200% of the federal poverty level. With this City Plan, we hope to promote household economic self-sufficiency.

Low-income population

LOW-INCOME (<200% FPL) POPULATION BY AGE GROUP, GREATER HARTFORD, 2017

| LOCATION | ALL AGES, POVERTY STAT. DETERMINED | ALL AGES, LOW- INCOME | LOW-INCOME | AGES 0-17, POVERTY STAT. DETERMINED | AGES 0-17, LOW- INCOME | AGES 0-17, LOW- INCOME RATE | AGES 0~5, POVERTY STAT. DETERMINED | AGES 0-5, LOW- INCOME | AGES 0-5, LOW-INCOME RATE |
|------------------|--|-----------------------------|------------|---|------------------------------|--------------------------------|--|-----------------------------|------------------------------|
| United States | 313M | 102.5M | 331 | 72.4M | 30.6M | 421 | 23.4M | 10.6M | 46t |
| Connecticut | 3,486,033 | 802,453 | 291 | 752,655 | 225,715 | 301 | 221,412 | 72,246 | 325 |
| Greater Hartford | 937,534 | 222,388 | 241 | 201,741 | 63,023 | 310 | 59,884 | 19,846 | 33% |
| Hartford | 117,628 | 66,750 | 574 | 30,058 | 22,170 | 74% | 9,863 | 7,517 | 76% |



Research

Relying on data and facts

A sense of security encompasses more than just a secure and stable income. In Hartford, too many residents are uncertain that their basic needs will be met. A quarter of Hartford residents are food and transportation insecure: they don't have enough food or access to transportation, which means they are at risk of poor health. This City Plan tries to address these inter-related issues and bring dignity to everyone.

Financial insecurity

SHARE OF ADULTS, GREATER HARTFORD, 2018

| LOCATION | JUST GETTING BY | LESS THAN 2MD SAVINGS | NEGATIVE NET WORTH | FOOD INSECURE | UTILITY SHUTOFF THREAT | TRANSPORTATION INSECURE | NO BANK ACCOUNT |
|-------------|-----------------|--------------------------|-----------------------|---------------|---------------------------|-------------------------|-----------------|
| Connecticut | 331 | 331 | 17% | 13% | 10% | 12% | 92 |
| GH | 33% | 341 | 17% | 14% | 12% | 12% | 92 |
| Hartford | 49% | 461 | 291 | 231 | 241 | 261 | 23% |

The demographics of Hartford are dramatically different from the region, state, and nation. One-third of our residents identify as black, and 44% identify as having Latino ethnicity. The city is 15% white, down from 30% in 1990. At the same time, we have opened our doors to a 22% foreign-born population. This City Plan recognizes and celebrates this diversity, which our City Plan survey told us was one of our most-appreciated strengths.

Characteristics by race and origin

POPULATION OF GREATER HARTFORD BY RACE AND IMMIGRATION HISTORY, 2017

| LOCATION | TOTAL POPULATION | PERCENT | PERCENT BLACK | PERCENT LATINO | PERCENT ASIAN | PERCENT OTHER RACE | FOREIGN-BORN POPULATION | PERCENT FOREIGN BORN |
|------------------|------------------|---------|------------------|-------------------|------------------|-----------------------|----------------------------|-------------------------|
| United States | 321,004,407 | 624 | 12% | 18% | 51 | 34 | 43,028,127 | 13% |
| Connecticut | 3,594,478 | 681 | 10% | 15% | 4% | 34 | 511,893 | 14% |
| Greater Hartford | 975,902 | 651 | 12% | 16% | 5% | 24 | 141,067 | 15% |
| Hartford | 124,390 | 15% | 35% | 44% | 3% | 34 | 27,154 | 224 |

We are also diverse with respect to the types of households we maintain. A greater percentage (35%) of our population lives alone than the state as a whole. And just 8% of our families are married with children. Over the next 15 years, we are not sure how household makeup is expected to change. The important thing is that we ensure through this City Plan and beyond that Hartford remains a place where all types of households feel welcome.

Household structure

HOUSEHOLDS BY TYPE, GREATER HARTFORD, 2017

| LOCATION | TOTAL HOUSEHOLDS COUNT | MARRIED, W/ CHLD. COUNT | MARRIED, W/ CHLD. SHARE | MARRIED, NO CHLD. COUNT | MARRIED, NO CHLD. SHARE | SINGLE, W/ CHLD. COUNT | SINGLE, W/ CHLD. SHARE | LIVING ALONE COUNT | LIVING ALONE SHARE | OTHER HOUSEHOLDS COUNT | OTHER HOUSEHOLDS SHARE |
|------------------|------------------------------|-------------------------------|-------------------------------|-------------------------------|-------------------------------|------------------------------|------------------------------|--------------------------|--------------------------|------------------------------|------------------------------|
| United States | 118.8M | 22.7M | 19% | 34.7M | 29% | 10.8M | 9% | 32.9M | 281 | 17.7M | 15% |
| Connecticut | 1,361,755 | 259,868 | 19% | 404,743 | 30% | 116,400 | 9% | 383,275 | 28% | 197,469 | 15% |
| Greater Hartford | 374,482 | 68,955 | 18% | 107,721 | 29% | 33,978 | 9% | 107,091 | 29% | 56,737 | 15% |
| Hartford | 45,822 | 3,753 | 8% | 6,064 | 13% | 9,053 | 20% | 16,165 | 35% | 10,787 | 24% |



Prior Plans Aligning efforts


We did not want to create this vision from scratch.

This City Plan aligns past and current efforts of many groups working across the city into a shared vision.

We incorporated and distilled dozens of documents and thousands of pages and drawings that had already been created. These documents—a wide range of plans, proposals, and projects—have benefitted from extensive public participation and input. They cover everything from local improvements to large regional infrastructure; neighborhood to downtown developments; and public, private, and non-profit initiatives.

This City Plan aligns and condenses the goals contained in these documents. These goals will also underpin the emerging Hartford 400 vision for our Connecticut Valley region.







Metropolitan

Long Range Transportation Plan





Progress Points 2016

Charter Oak Cultural Center Master Plan

Arterial Plan for

Hartford





25 Best Cities for

Perceton # "

WeHartford website





Recovery Strategy for Connecticut

Coltsville National

Park Visitor

Creative Charles

Creative



Hartford Park

System: Renewing a Historic Legacy

Capital City Parks Guide



Connecticut River

Heritage Trail





Connecticut's Agricultural





Hartford POCD One



Building Healthy Corridors



Bradley Airport Master Plan

Hartford Zoning







Park & Main



Hartford Climate

Stewardship

New England's





Connecticut

Commission on Fiscal Stability and

Hartford / East Hartford: An



Downtown North



Economic Impact of Green Multi-Use



Hartford Parks

Green Ribbon Task



Wildlands

Woodlands, Farmlands, and



Future Riverwalk













Hartford 2018 Climate Action Plan

Viability Study



Plans and Projects








Maple Avenue Revitalization Group Strategic Plan





Hartford 400









connecticut RIVER

connecticut VALLEY

capital



In developing this City Plan, the City of Hartford has worked with a group planning a broad, regional *Hartford 400* initiative. There's a practical reason for this: the City Plan coincides both in timing and intent with Hartford 400. But there's a deeper reason too: together, we can achieve more.

The Hartford 400 initiative started about two years ago, when an informal group of Connecticut Valley civic organizations—including City of Hartford representatives—began thinking about the year 2035. The group asked, "What kind of place will our valley and capital city be when we turn 400?" To find the answer, the group needed to get the broadest view of the valley and city right now. A quick survey revealed many great initiatives, large and small, with some completed, some under way, and others still in planning. But no comprehensive picture existed to tie them together into a shared vision.

A further review collected and distilled more than one hundred projects, programs, and plans across the valley—most developed with extensive public involvement—to determine if those efforts led in the same general direction. The answer was yes. When boiled down, the initiatives aligned remarkably well along a coherent set of goals: a valley and capital city which are more sustainable, prosperous, equitable, mobile, and vibrant.

Those five goals—simplified as Green, Grow, Live, Move, and Play—structure the proposed initial framework for Hartford 400, and the Hartford City Plan as well. If we focus on these goals, much can be achieved in the next fifteen years.

Who is Hartford 400? All of us who share this valley: each person, family, community, block, street, business, organization, company, town, and city.

If you would like to participate in the ongoing conversation about Hartford 400, please:

- visit the Hartford 400 website, at www.hartford400.org
- attend a public forum
- or write the Hartford 400 organizing committee at: addmyvoice@hartford400.org

Our thanks to the Hartford Foundation for Public Giving for supporting this important initiative.

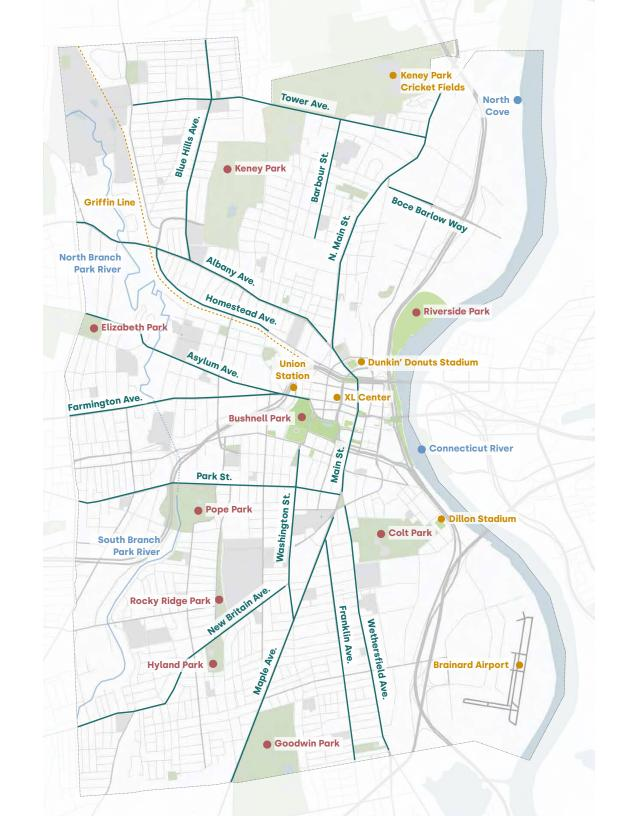


addenda

- hartford city map
- future land use map
- notes on state law
- acknowledgments
- image sources



Hartford City Map





Future Land Use Map





State Law Issues

The State of Connecticut requires the City of Hartford to create a new city plan every 10 years. The law that requires city plans is section 8-23 of the Connecticut General Statutes. The last city plan, called "One City, One Plan," was adopted June 17, 2010. In adopting this plan prior to June 17, 2020, we have satisfied the requirement to adopt a new city plan every 10 years.

The law also requires that the City include certain components in its plan. We have included each and every applicable component in our City Plan—and of course, tried to do much more. On the preceding page, you will find a Future Land Use Map, which is also required by state law, though it is important to stress that our zoning code is extremely flexible with regard to mixed uses. For that reason, the state-required Future Land Use Map is merely a guide, not an absolute mandate for the way future development may occur.

It is important to note that most of these required components are aimed to ensure suburban and rural communities are considering the "right" kind of future development. For example, state law requires plans to provide for affordable housing; Hartford already has the highest amount of affordable housing in the state, and we have continued to consider affordable housing in this plan. State law also requires plans to identify areas for sewerage expansion (not relevant to Hartford, which is entirely served by sewers) and ground drinking water; Hartford's land mass is essentially served entirely by existing utility lines, with new connections following procedures established by the local utility. State law also requires that the city review transit-oriented development and mixed-use zoning; Hartford's zoning code treats almost all of the city as a transit-oriented development zone, allowing dense, mixed-use zoning across wide swaths of the city.

Following the adoption of this plan, a separate letter will be sent to the State Office of Policy and Management regarding compliance with the requirements of state law. This letter will be on file with the Department of Development Services or its successor agency for inspection.



Acknowledgments

The Members of the Planning & Zoning Commission

Chair Sara C. Bronin Vice Chair Aaron Gill Gary Bazzano Andrew Cascudo Melvyn Colón Jonathan Harding Kevin Henry David McKinley Guy Neumann Josye Utick

would like to thank the following individuals and entities for their assistance in developing the ideas for this Plan:

City of Hartford

Mayor Luke A. Bronin Chief Operating Officer Thea Montañez Chief of Staff Vasishth Srivastava Director of Community Engagement Janice Castle Community Liaison David Grant Sustainability Coordinator Shubhada Kambli

Councilwoman Maly Rosado, President Majority Leader Thomas J. Clarke II Councilwoman Wildaliz Bermudez Councilman John Q. Gale Councilman Nick Lebron Councilman Josh Mitchom Councilman Marilyn E. Rossetti Councilman James Sánchez Councilwoman Shirley Surgeon

Director of the Department of Development Services Erik Johnson
Deputy Director of the Department of Development Services Randal Davis
Director of Planning Aimee Chambers
Director of Community Development Don Chapman
Director of Economic Development Erin Howard
Bike and Pedestrian Coordinator Sandra Fry
Principal Planner Elizabeth Sanderson
Planning Administrator Vanessa Walton

Director of the Department of Public Works Walter Veselka Deputy Director of the Department of Public Works Michael Looney City Engineer Frank Dellaripa

Director of the Department of Health Liany Arroyo City Epidemiologist Tung Nguyen

And all of the staff of the Office of the Mayor, the Court of Common Council, and all of the City departments who assisted with this Plan.

Institutional Partners

The Hartford Foundation for Public Giving and President Jay Williams Metro Hartford Alliance and President David Griggs iQuilt Partnership and Executive Director Jackie Mandyck and Program Manager Phil Shattuck
Hartford Next (formerly Hartford 2000)

Vision & Graphic Design

"Harford 400" concept and foundational materials by Suisman Urban Design and Doug Suisman Graphic design by Sean Christensen of Suisman Urban Design Website design by Tara Cantor



Acknowledgments

Working Group Members

Jasmin Agosto Yvon Alexandre Joey Battaglia Namulen Bayarsaihan Mubera Bećirović Nuchette Black-Burke

Leticia Blanco Steven J. Bonafonte Debra Borrero Jim Boucher Lindaluz Carillo Charlie Carson

Charlie Carson
Julio Concepción
Michelle Cote
Leticia Cotto
Alton Davis

Jeff Devereux Taneisha Duggan

Yahaira Escribano Mary Falvey Janice Flemming Mary Jane Foster Britney Foulds Rhona Free Rory Gale Brian Gallagher

Norman Garrick Armindo Gomes Francisco Gomes Samuel Gray Briann Greenfield

Vicki Gallon-Clark

Marion Griffin Carlos Hernández-Chávez

Rich Hollant Meg Hourigan Elsa Huertas Raul Irizarry AJ Johnson Max Kothari

Jennifer Little-Greer Bongi Magubane Tim Malone

Yvonne Matthews Kevin McKernan Julio Mendoza Daniel Mitchell Matthew Morgan Carlos Mouta Nichelle Mullins

LB Muñoz Ojala Naeem

Mark Overmyer-Velasquez

Alex Peterson

John Vincent Pica-Sneeden

Julia Pistell
Jules Pitt
Curtis Porter
Sam Pudlin
Kerrice Reynolds
Kevin Rivera
Galo Rodriguez
Fernando Rosa
Liz Rotavera
Hugh Russell

Annette Sanderson Vicki Shotland Michael Siedenfeld Yolande Spears Glendowlyn Thames Lilly Velez-Herrera

Herb Virgo Cary Wheaton Patricia Williams Michael Zaleski

City of Hartford Board & Commissions

Members of the Advisory Commission on the Environment, Commission on Cultural Affairs, Energy Improvement District Board, Food Policy Advisory Commission, Historic Properties Commission, Tree Commission, Zoning Board of Appeals

And all of the chairs and members of all City of Hartford boards and commissions who participated in this Plan

Hosts of City Plan Meetings

Asylum Hill NRZ, Center for Latino Progress, Chrysalis Center, CoLab, Connecticut Historical Society, EcoSpace, Fitzgerald Halliday, Hartford Seminary, Hartford Youth Scholars, Mark Twain House, Metro Hartford Alliance, North End Senior Center, Parkville Market, South End Senior Center, Theaterworks, Transport Hartford, Trinity College, UConn Hartford, Upward Hartford, West End Civic Association, West Indian Social Club, Youth Service Corps

School Leadership

Hartford Public Schools Superintendent Leslie Torres-Rodriguez CREC Schools Superintendent Timothy Sullivan

Interns

Kevin R. Fitzgerald (lead intern), with Kayla Crucetts, Duncan Grimm, Brian Lampert, Caleb Lincoln, and Heba Naqvi

Students of University of Hartford School of Architecture Professor Michael Crosbie



Image Sources

Order listed: left to right, top to bottom

All images in this publication have been given to credit to the author or source as completely as possible. Any omissions or errors are not intentional. To make a correction, please email: info@hartford2035.org



- 3 Joe Gaylor
- 5 Google Maps/Snazzy Maps
- 8 Andy Hart; Andy Hart; Suisman Urban Design; Hartford BID; City of Hartford; WNPR/Nicole Leonard; Andy Hart; Andy Hart; Sara C. Bronin; Hartford Public Library
- 11 Unknown
- 12 Suisman Urban Design; Michael Bell/The Face of Connecticut; Unknown
- 13 Thomas Cole; Suisman Urban Design/Esri; UConn Library MAGIC; Park Watershed
- 14 Frederick Edwin Church/Wadsworth Atheneum; Suisman Urban Design/Esri; Suisman Urban Design; Christopher Boswell/Adobe Stock
- 16 The New York Times Archives; USPS; Coin Community Members
- 17 Josh/Adobe Stock
- 18 Andy Hart
- 19 Sara C. Bronin; Sara C. Bronin; SolarizeCT; Andy Hart; Henry Hester/ Friends of Keney Park; Sara C. Bronin; Park Watershed; Sara C. Bronin; CT DOT; Suisman Urban Design; Keney Park Sustainability; Sara C. Bronin
- 20 Andy Hart; Sara C. Bronin
- 21 Michael Gras/Creative Commons; Andy Hart; Heather Dionne
- 22 Andy Hart; Andy Hart; City of Hartford
- 23 Army Corps of Engineers; Community Solutions; Sara C. Bronin
- 24 Andy Hart; City of Hartford; CT DEEP
- 25 Blue Earth Compost; Sara C. Bronin
- 26 Christopher Boswell/Adobe Stock
- 27 City of Hartford; Upper Albany Main Street; Defining Studios; Hartford Business Journal; Suisman Urban Design; City of Hartford; Upward Hartford; JCV Freelance Photography LLC; WFSB; CRCOG; Preservation Connecticut; Upper Albany Main Street
- 28 MASS Design Group; Upper Albany Main Street; First & Last Bakery and Cafe; Spanish American Merchants Association
- 29 BVH; Riverfront Recapture; Sara C. Bronin
- 30 Parkville Market; Andrew Peterson; Klaudio Coku; Suisman Urban Design
- 31 WNPR/Shana Sureck; Andy Hart; Sara C. Bronin
- 32 Helder Mira; Nick Addamo
- 33 Sara C. Bronin; Trinity College; WNPR/Shana Sureck
- 34 Boys and Girls Club

- 35 Southside Institutions Neighborhood Alliance; Journey Home CT; Riverfront Recapture; Community Solutions; Laura Settlemyer; Knox Hartford; Hartford Public Schools; Connecticut Mills; Swift Factory; City of Hartford; Andy Hart; Hartford Promise
- 36 Dinea Frasca, Jonathan Klemonsky; Andy Hart; City of Hartford
- 37 Riverfront Recapture; Peter Hvizdak/Hearst Connecticut Media; Andy Hart
- 38 WNPR/Nicole Leonard; Andy Hart; Andy Hart
- 39 Reentry Welcome Center; City of Hartford; City of Hartford
- 40 Hartford Public Schools; Andy Hart; Hartford Public Schools
- 41 City of Hartford; City of Hartford
- 42 Suisman Urban Design
- 43 BiCi Co.; City of Hartford; Sara C. Bronin; Sara C. Bronin; Peter Hvizdak/Hearst Connecticut Media; Sara C. Bronin; Sara C. Bronin; Joe Gaylor; City of Hartford; CT Airport Authority; BiCi Co.
- 44 STV Inc.; CT Airport Authority
- 45 Andy Hart; Hartford BID; Suisman Urban Design; BiCi Co.
- 46 CT Transit; Evan Coulson
- 47 Andy Hart; CT DOT; John Q. Gale
- 48 Suisman Urban Design; Andy Hart; Yashika Singh
- 49 Suisman Urban Design; Keney Park Sustainability Project; Andy Hart; Riverfront Recapture
- 50 The iQuilt Plan
- 51 Andy Hart; City of Hartford; Andy Hart; Riverfront Recapture; Open Studio Hartford; Wangkun Jia/Shutterstock.com; Sara C. Bronin; Ryan Caron King; Live Hartford; Wadsworth Atheneum; Luke A. Bronin; WNPR/Frankie Graziano
- 52 Raul Irizzary; Front Street District Instagram; Hartford Public Schools
- 53 Theaterworks; Sara C. Bronin; Andy Hart; Hartford Public Library
- 54 Stowe Center; Mark Twain House & Museum; Sara C. Bronin
- 55 Ritu Patel; Sara C. Bronin; Andy Hart
- 56 Andy Hart; Andy Hart; Andy Hart; Andy Hart
- 57 Goodwin Hotel: Hartford BID: The iQuilt Plan
- 58 Constanza Segovia
- 61 City of Hartford; City of Hartford; Sara C. Bronin
- 62 Sara C. Bronin: Sara C. Bronin: Sara C. Bronin
- 53 DataHaven
- 68 City of Hartford

Back cover: Andy Hart



